

DRUMMOND CARPENTER engineering + research

Service-Disabled Veteran-Owned Small Business




Groundwater **Sustainability** Modeling in the **Cambrian-Ordovician** Aquifer

Nathan Holt, PE, Drummond Carpenter Mike Gannon, Iowa Geological Survey

> 2/26/2020 1 of 16

"The Cambrian and Ordovician sandstones...are hundreds of feet thick in the aggregate and underlie thousands of square miles: There are...vast volumes of water stored in the Prairie du Chien and other limestones belonging to the same artesian system. It is assumed that this reservoir...is practically inexhaustible."

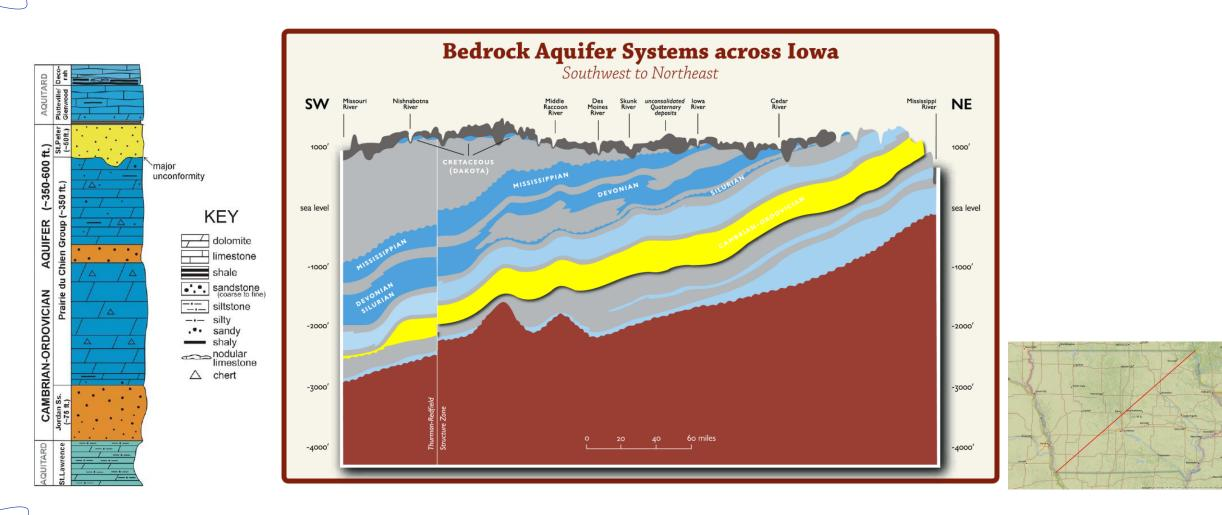


- 1927 Iowa Geological Survey Annual Report (p.72)





The Cambrian-Ordovician (Jordan) aquifer is one of lowa's most productive and relied upon aquifers.



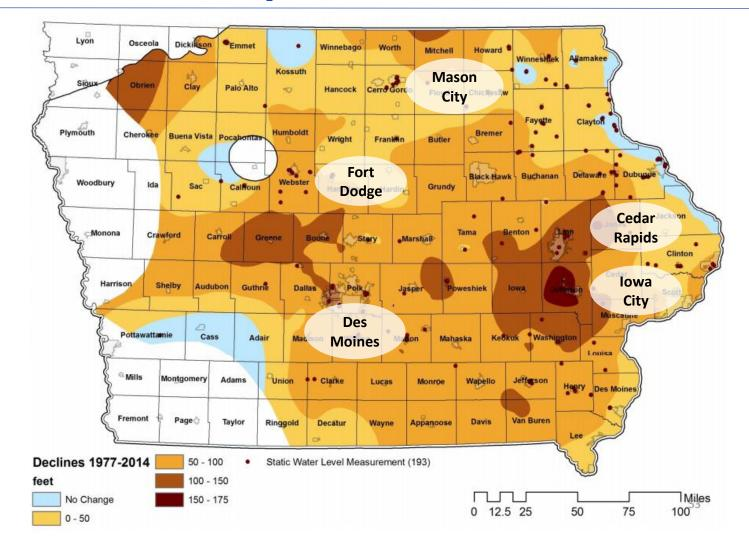


2/26/2020

3 of 16



Water levels in the aquifer have been declining in certain areas over the past several decades.



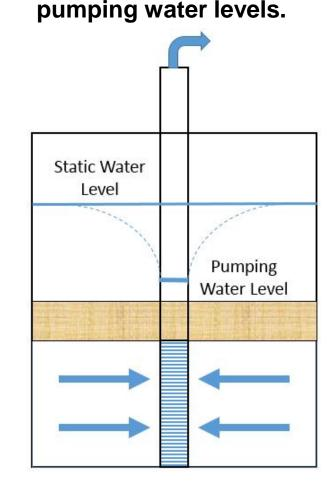




New regulations were introduced in 2014 to reflect improved science and better manage the aquifer.

	Declines from 1978 Potentiometric Surface			
Tier 1	< 300 feet	<50%		
Tier 2	300 – 400 feet	50-75%		
Tier 3	> 400 feet	>75%		

*Dependent on whether top of aquifer is greater or less than 600 feet from 1978 surface (Horick and Steinhilber, 1978)



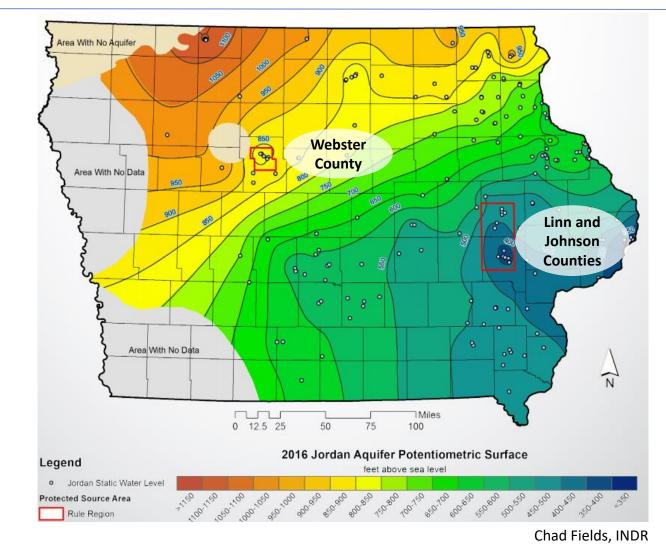
Tier criteria based on



2/26/2020

5 of 16

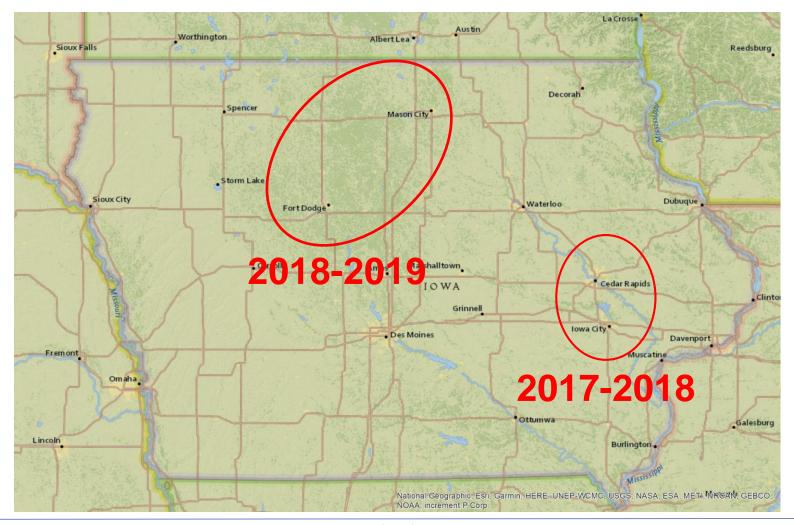
New regulations also identified two protected water source areas.







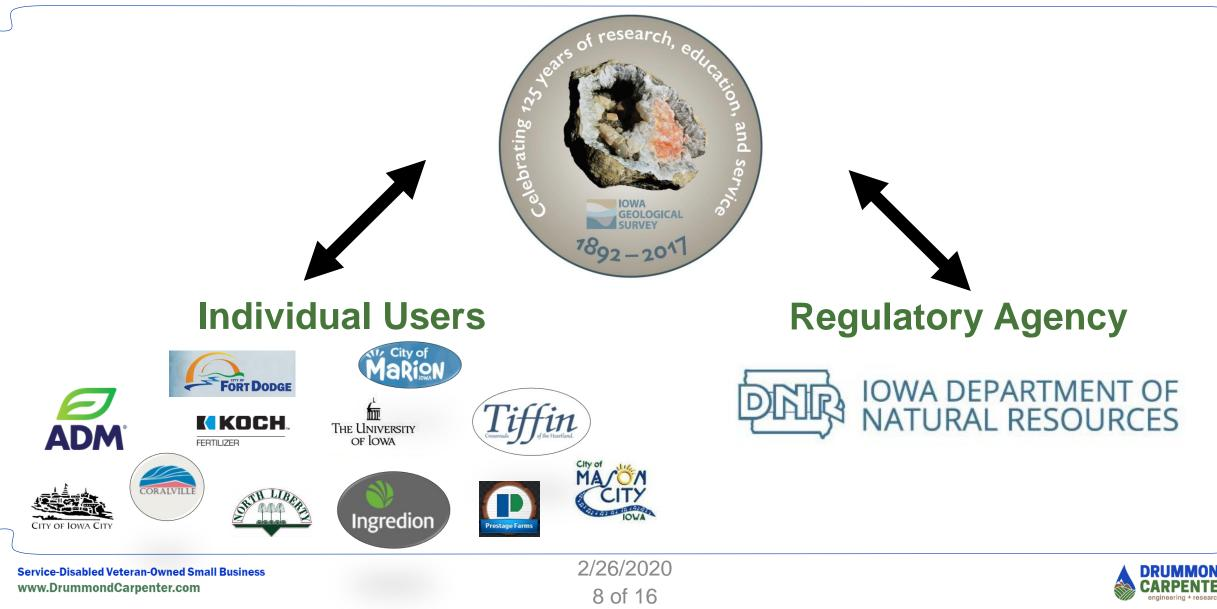
The IGS began a multi-year groundwater modeling project to develop a tool for long-term aquifer management.





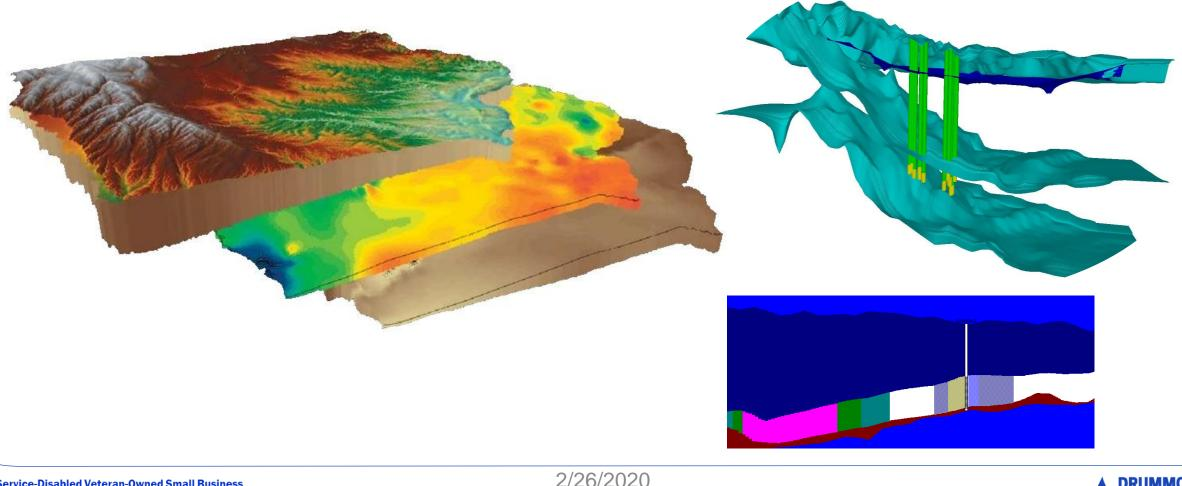


The project was a *collaborative* effort between individual water users, the DNR, and the IGS.



A statewide CO aquifer model was adapted to evaluate areas of interest and local wellfields.

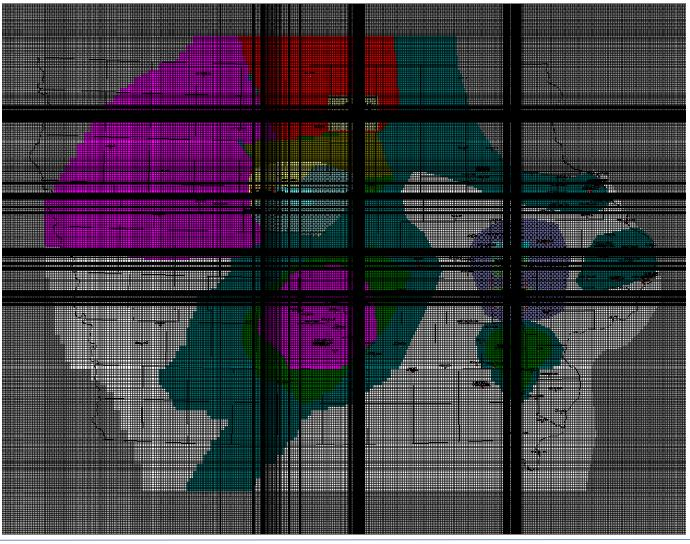
Geological Surfaces, Well Information, and Usage



2/26/2020 9 of 16

A statewide CO aquifer model was adapted to evaluate areas of interest and local wellfields.





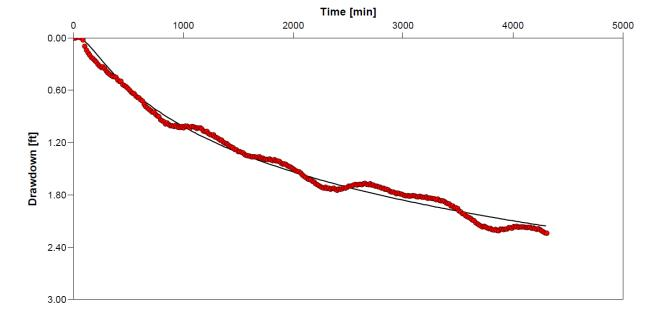
Service-Disabled Veteran-Owned Small Business www.DrummondCarpenter.com 2/26/2020 10 of 16



A statewide CO aquifer model was adapted to evaluate areas of interest and local wellfields.

Collect Local Aquifer Information

- Historic Water Levels
- Pump Tests



Calculation using Theis					
Observation Well	Transmissivity	Hydraulic Conductivity	Storage coefficient	Radial Distance to PW	
	[ft²/d]	[ft/d]		[ft]	
OB1 (84022)	8.75 × 10 ³	2.82 × 10 ¹	7.35 × 10 ⁻⁴	2670.0	


2/26/2020 11 of 16



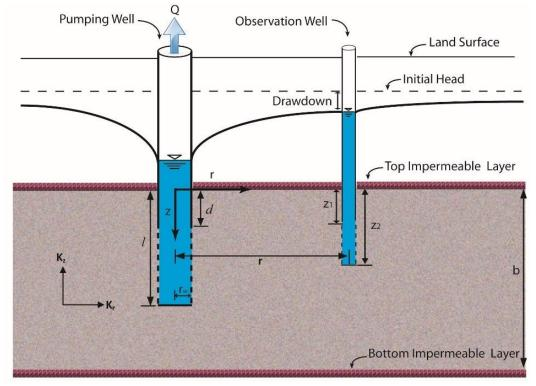
The model was calibrated to (1) static water level time series and (2) pump test drawdowns.

Static Water Levels





Drawdown



Los Alamos National Security LLC

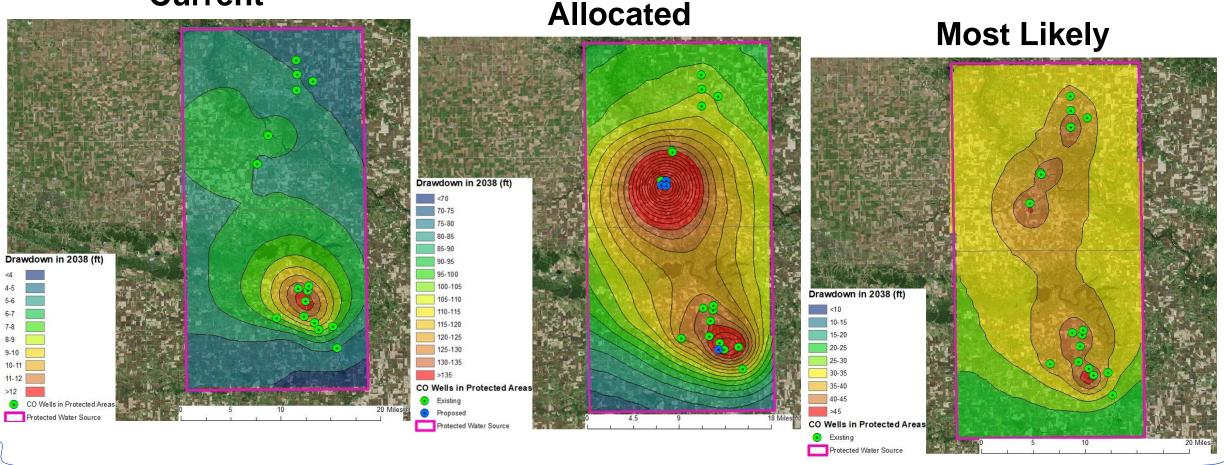


2/26/2020 12 of 16

Regionally, the model provides regulators with a tool for long-term management.

Linn and Johnson Counties

Current



Service-Disabled Veteran-Owned Small Business www.DrummondCarpenter.com 2/26/2020 13 of 16

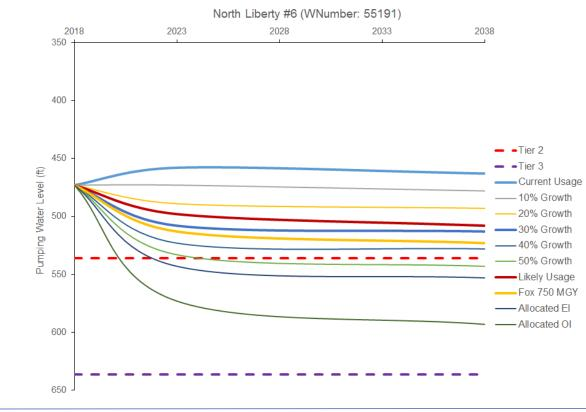


City of North Liberty

"The model has allowed the city to maximize water production while minimizing the impact on the aquifer. It's been a win-win for the city and the other area water users." - Greg Metternich, North Liberty Water Manager



Mike Gannon (left, IGS) meeting with North Liberty's Greg Metternich (right) and Shannon Kopecky (center).





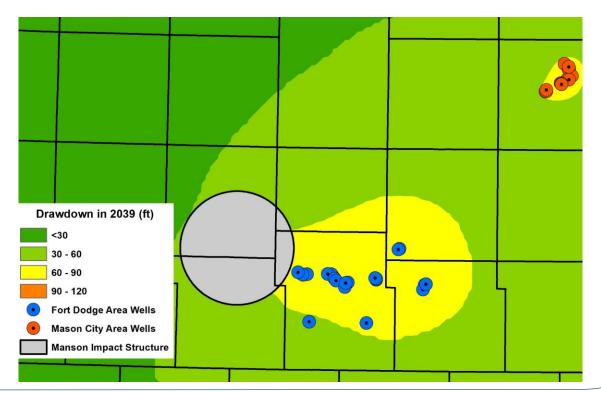
2/26/2020 14 of 16



City of Fort Dodge

• Additional wells and a significant increase in water usage for the new industrial park.

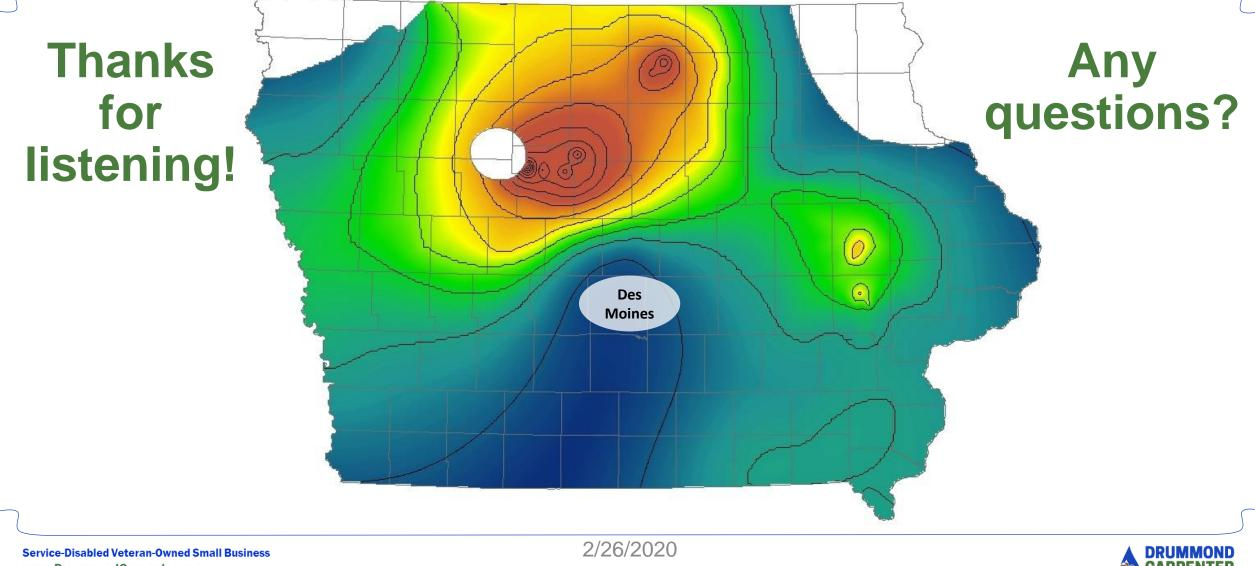




2/26/2020 15 of 16



The regional groundwater model is being successfully applied to local water use and management evaluations.



www.DrummondCarpenter.com

16 of 16

