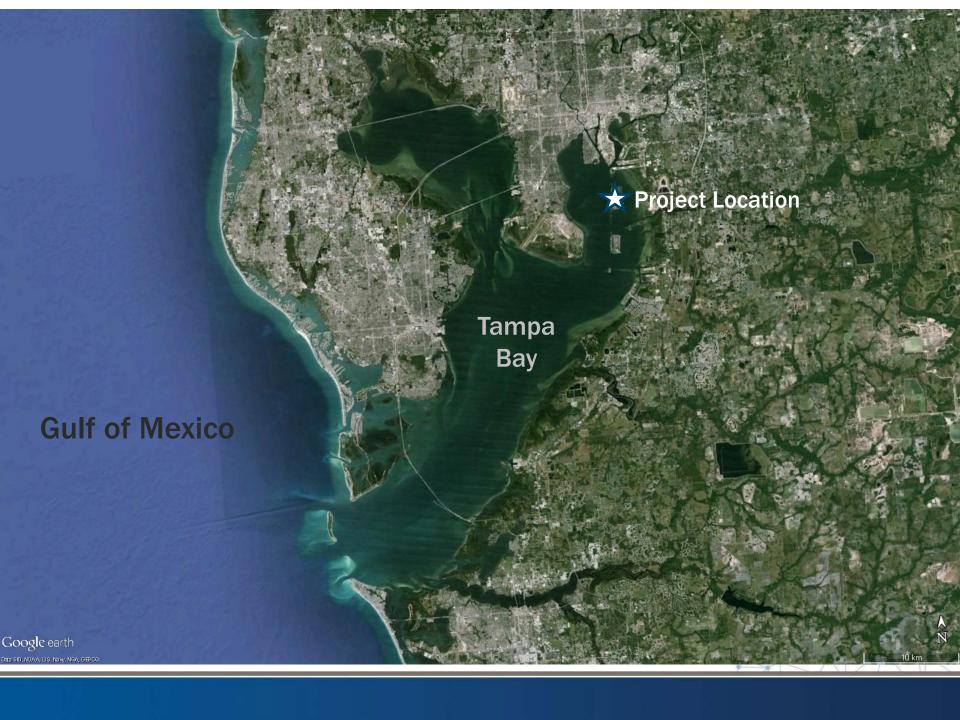


MULBERRY PHOSPHATE TRUSTEES ACHIEVE OYSTER REEF RESTORATION IN HILLSBOROUGH BAY, FLORIDA

Erin A. Hague, CEP, Senior Coastal Ecologist







Background

1997 Mulberry Phosphates Phosphogypsum Stack Breached

2000 NOAA and FDEP formed Restoration Council ("Trustees")

2008 Final Estuarine Restoration Implementation Plan

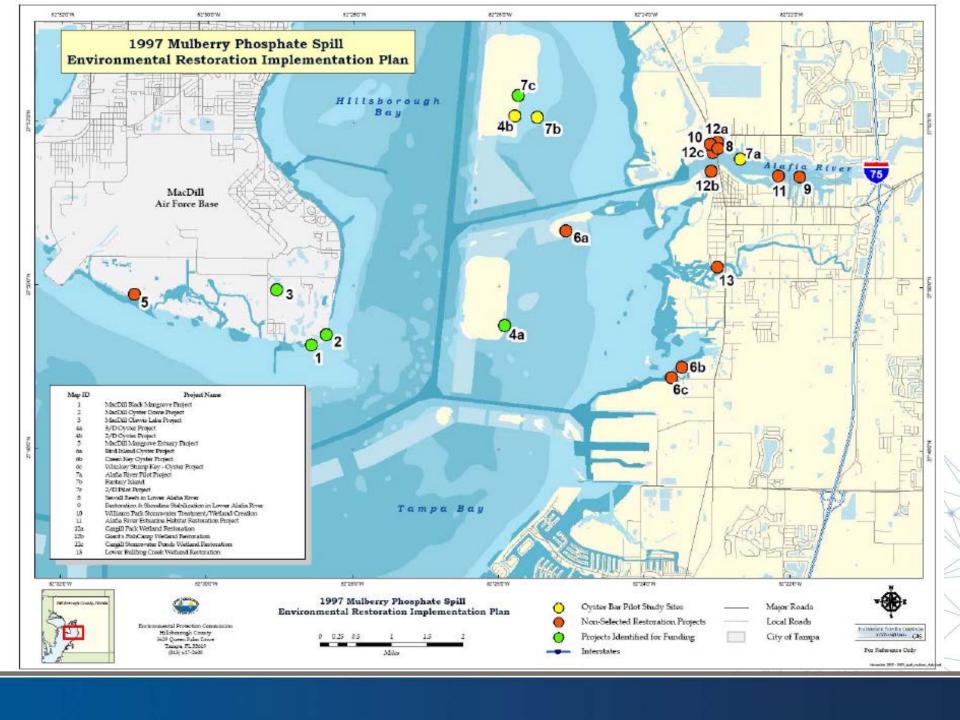
2013 Tetra Tech Team Selected



Purpose & Need

Goals of 2008 Final Estuarine Restoration Implementation Plan

- Maximum possible oyster reef habitat area eastern shoreline of Spoil Island 2D
- Avoid disturbing nesting shorebirds during reef installation
- Protect existing resources
- Conserve existing habitats on Spoil Island 2D







Siting, Approach & Design - Phasing


Phase I (June 2013 - June 2014)

- Review Existing Information
- Preliminary Site Investigations
- Project Initiation & Scoping Meeting
- Stakeholder and Trustee Coordination
- Final Design
- Permitting & Regulatory Approval

Phase II (June 2014 – June 2015)

- Project Implementation Reef Creation
- Reporting





Siting, Approach & Design - Constraints

Migratory Bird Management

- Port Tampa Bay Migratory Bird Interagency Protection Committee (MBIPC)
- AMOY nesting season protection
- Audubon project liaison to MBIPC and daily bird monitoring





AMOY territories occupied at least once on Spoil Island 2D and Fantasy Island between 1990 – 2007 (Hodgson et al. 2008)

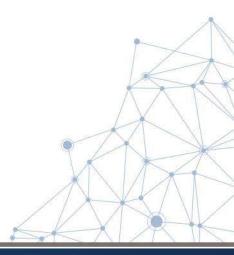


Siting Approach & Design

Baseline Investigations

- Nearly continuous, sparse shoalgrass cover (<10%)
- Established mangrove fringe community
- Narrow oyster reef bar
- Shallow, intertidal shoreline platform







Siting, Design & Approach – Wave Analysis & Rock Stability

Design Criteria

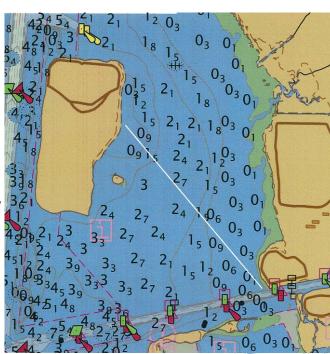
- 25-year wave conditions
- Periodic exposure for foraging AMOY

Design Conditions

- Wind speeds, water levels, bathymetry
 - Wave Conditions depth-limited

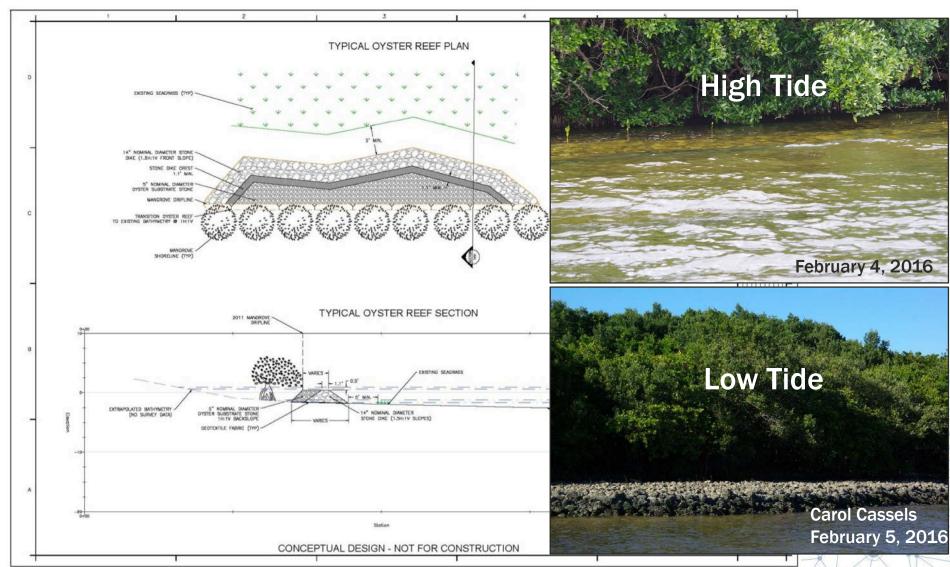
Reef Design

- Rock size for stability and oyster reef growth
- Filter layer to prevent settlement
- FDOT Standard Production Grade economic and available





Siting, Approach & Design





Siting, Approach & Design – Adaptive Management

Permitted Design & Footprint

- 16 oyster reefs segments
- 28,350 sf (0.65 acre) of reef substrate

Contracted Design & Footprint

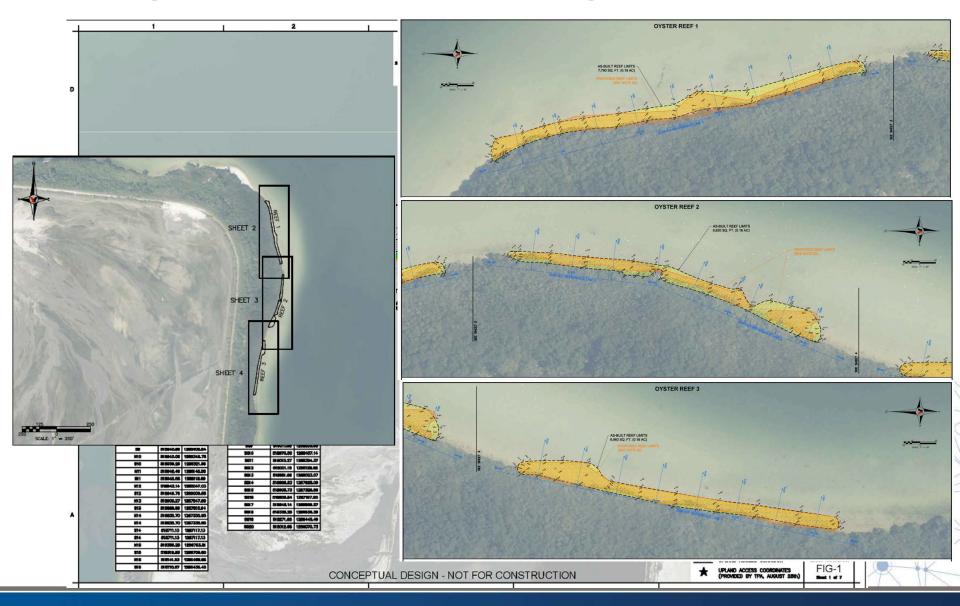
- 2 oyster reef segments
- 1,200 cy of limestone
- 12,975 sf (0.29 acre) of reef substrate

Implemented Design & Footprint

- Changed site conditions
- 3 oyster reef segments
- Single, unified installation
- 1,100 cy of limestone
- 21,470 sf (0.49 acre) of reef substrate created
- 76% of permitted reef created
- No increase in Project cost

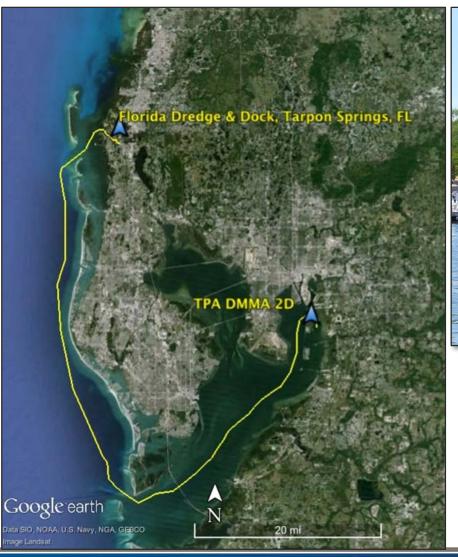


Siting, Approach & Design





Implementation - Vessel Access








Implementation - Reef Creation





Implementation - Reef Creation






Implementation - Reef Creation





Implementation - Migratory Bird Protection







Inter-agency Site Inspection - June 25, 2015










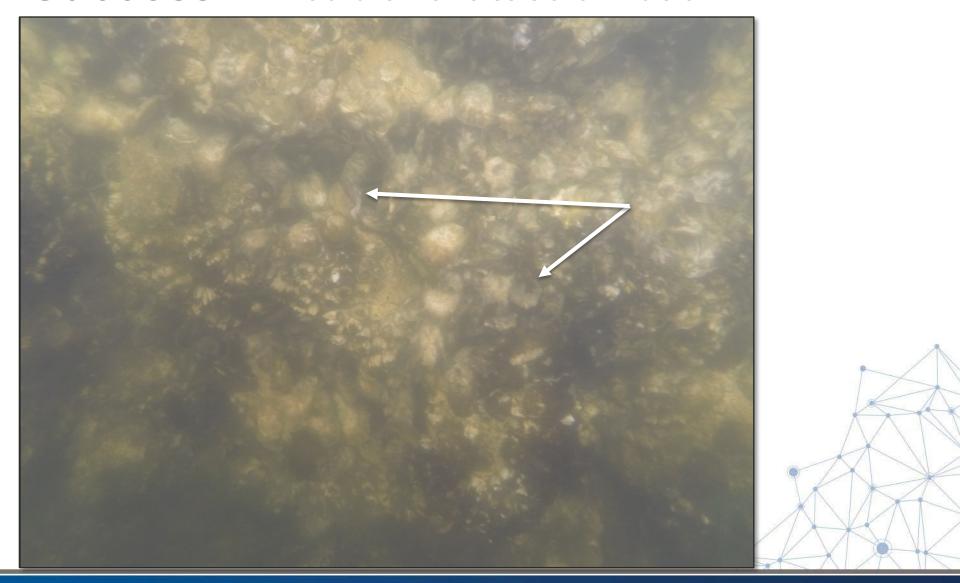














Co-authors

Craig J. Kruempel Tetra Tech, Inc.

Ann B. Hodgson, PhD Resource Designs Inc.

Daphne Boothe
NOAA Restoration Center

Thomas M. Ash
Environmental Protection
Commission of Hillsborough
County

Judy Ashton
Florida Department of
Environmental Protection



Acknowledgments



Funding provided by NOAA



Resource Designs, Inc.

















Questions?



ErinHague@tetratech.com +1 (561) 735-0482 Ext. 232