Microalgae as a Powerful Tool in Assessment of Ecological Health of Biscayne Bay Nearshore Habitats in Support of the Biscayne Bay Coastal Wetlands Restoration Project

Wachnicka, A.¹, Browder, J.², Bouck, D.², Kelble, C.², Visser, L.², Jackson, T.², Bellmund, S.³









Algae Bloom Leads To Smelly Biscayne Bay

July 19, 2013 9:36 PM

led Under: Algae Bloom, Biscayne Bay, Card Sound, Environment, Polution, Rickenbacker Causeway, Runoff



KEY BISCAYNE (CBS4/The Miami Herald) – An algae bloom has hit Biscayne Bay and it is possibly one of the biggest in history.



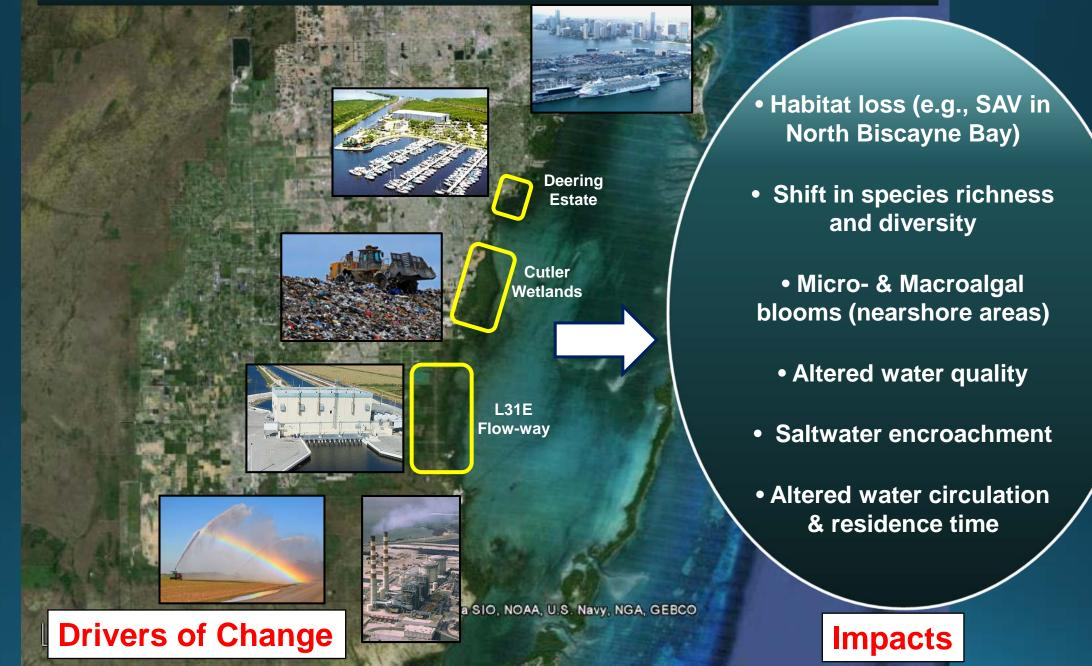
Courtesy of: Inger Hansen (FDEP)

Algal bloom North of Convoy Point, June 28th, 2013)



- All the species form long chains (colonies) and have long spines (cetae)
- Can easily kill fish even at low densities and abundance!!!!
- The abundance of *Chaetoceros* spp. was absolutely staggering, especially in Card Sound & Barnes Sound!!!
- Possible impact on South Florida
 Economy

Factors Affecting Biscayne Bay Ecosystem

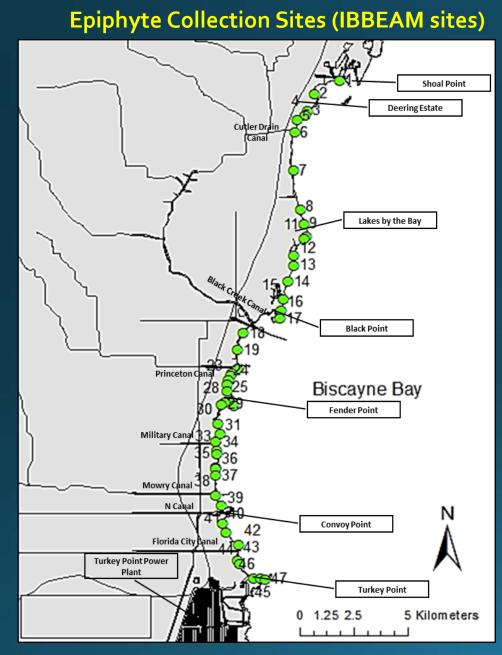


2014/2015 Surveys – Study Goals

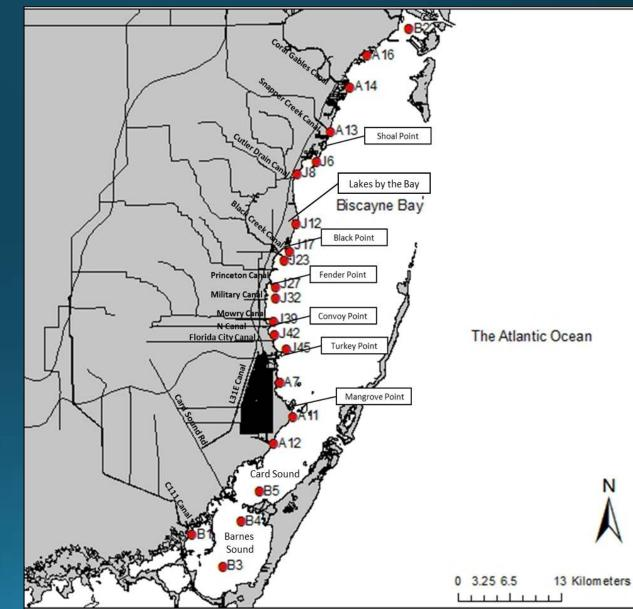
1. Assess hydro-ecological conditions in nearshore areas of Biscayne Bay based on spatial and temporal distribution of epiphytic and planktonic algal communities

2. Identify "Hot Spots"

Study Area



Plankton Collection Sites



Methods





Algae – Powerful Ecological Indicators

• Ubiquitous distribution (most)

Relevant to ecosystem – form the base of food web

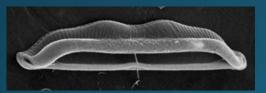
Easy to identify

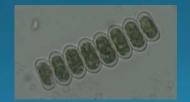


Diverse and species rich – provide large amount of ecological information and statistical power in analyses

Strong relationships between algae & water quality

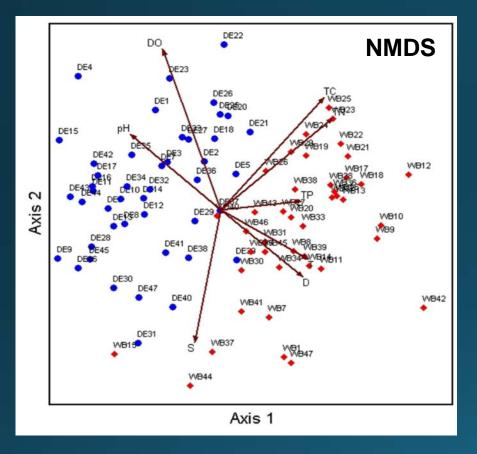
Respond quickly to environmental changes

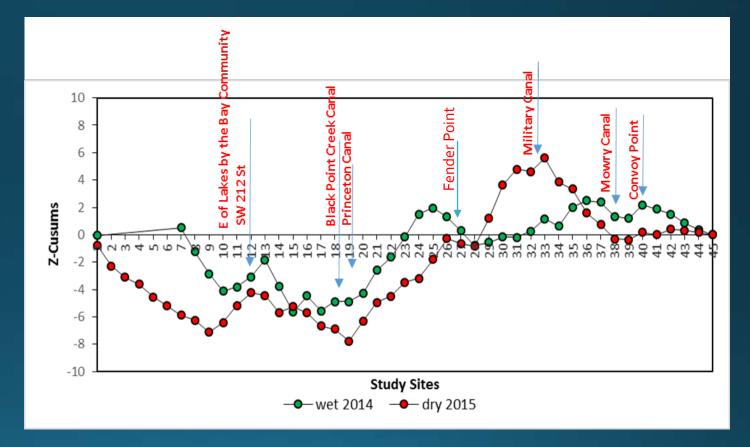






Seasonal Differences Among Sites in Algal Assemblages (Left) & Water Quality (Right)

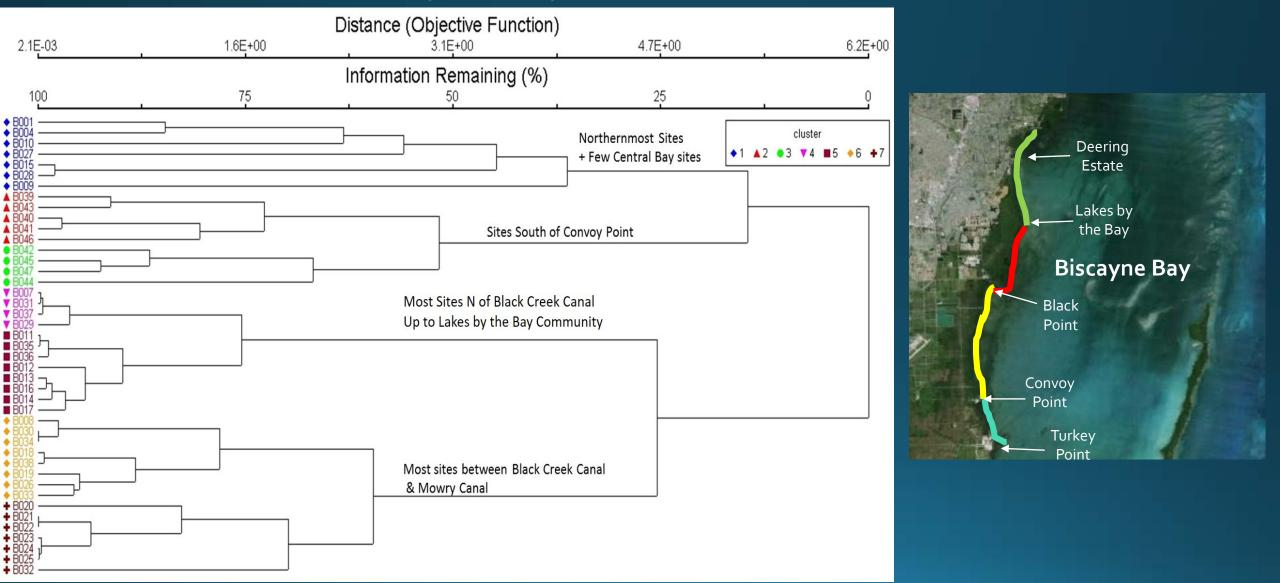




N S

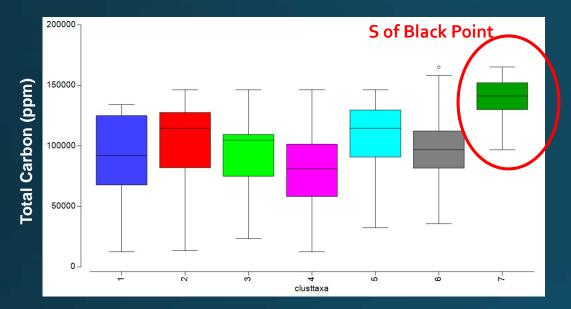
Wachnicka, Browder et. al. 2016 NRC Report

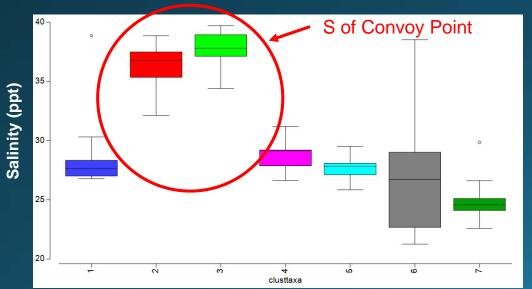
Spatial Difference In Epiphytic Communities Along The Biscayne Bay Coast In Wet Season 2014

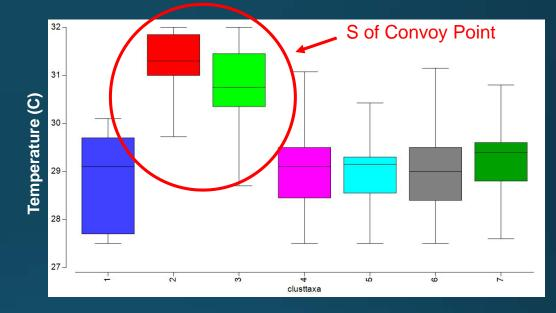


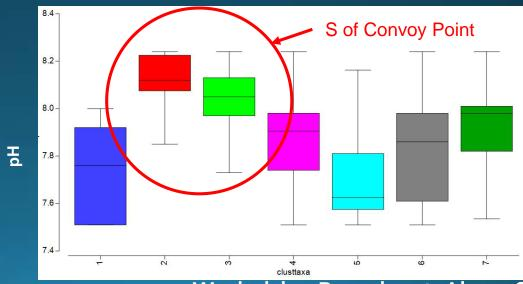
Wachnicka, Browder et. Al. 2016 NRC Report

Significant Differences In Water Quality Variables Among Wet Season 2014 Clusters



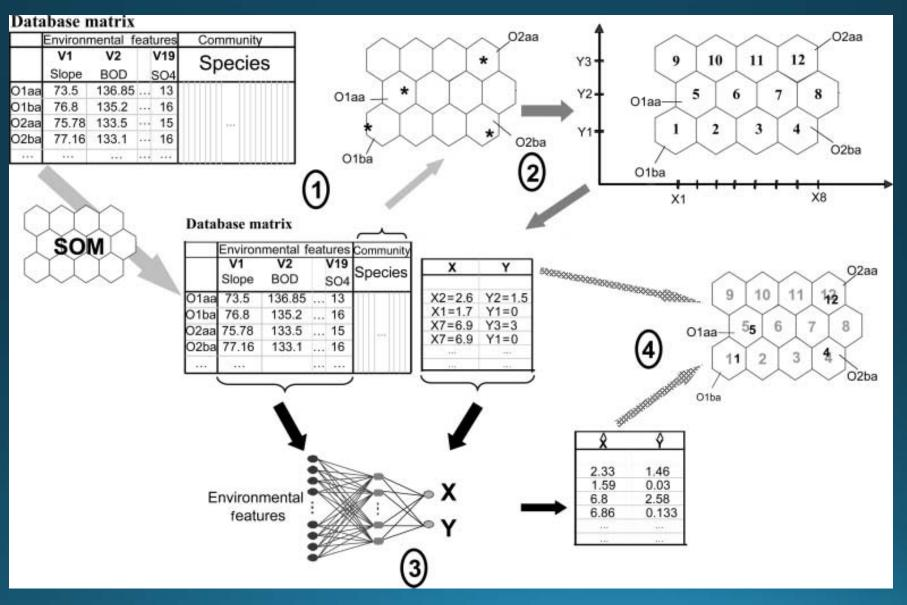


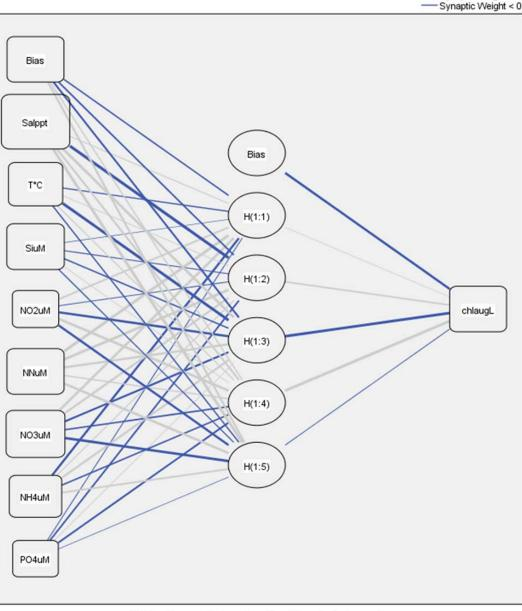




Wachnicka, Browder et. Al. 2016 NRC Report

Modeling The Structure Of Diatom Assemblages Using Artificial Neural Networking (ANN) Algorithms





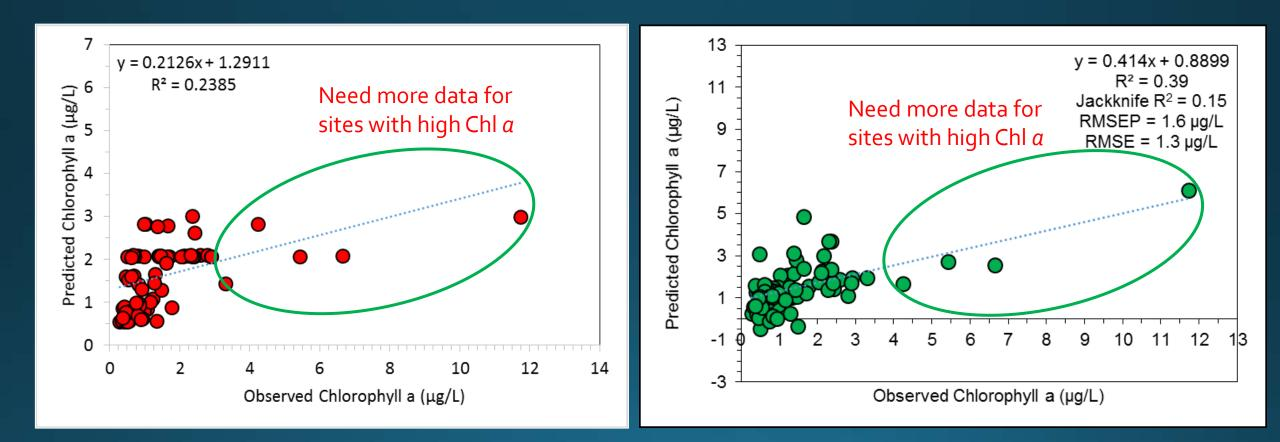
Synaptic Weight > 0

Hidden layer activation function: Hyperbolic tangent Output layer activation function: Identity

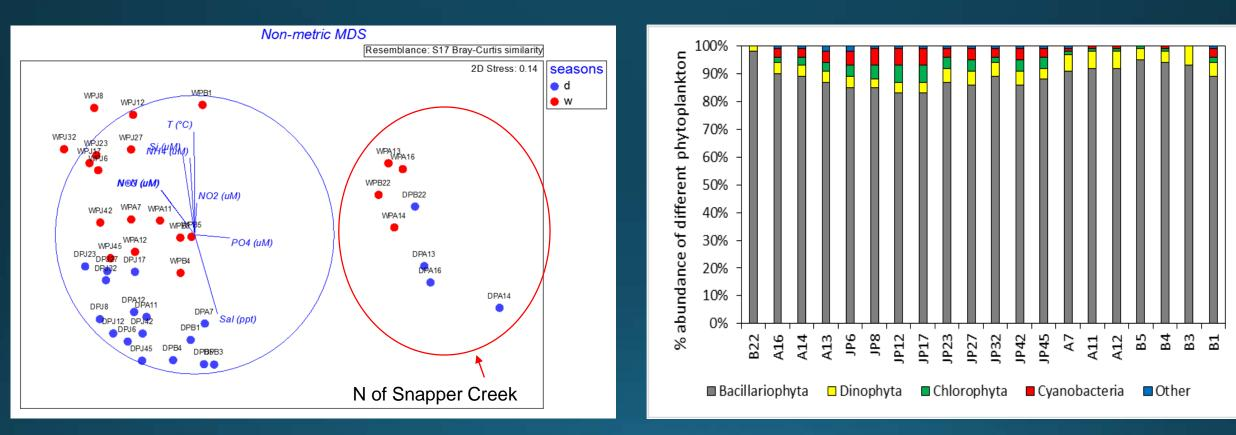
ANN Architecture Applied To Water Quality Data And Chlorophyll *a* Concentration

Wachnicka, Browder et. Al. 2016 NRC Report

Observed Vs. ANN (Left) & WAPLS (Right) Model-predicted Chlorophyll *a* Concentration Values

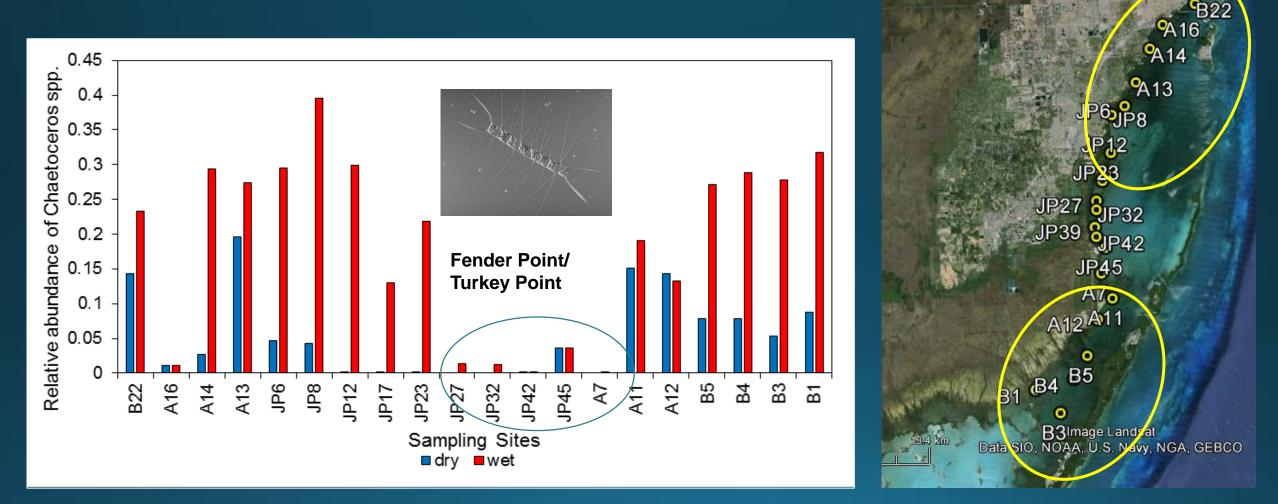


Seasonal Differences In The Abundance Of Phytoplanktonic Communities - Dry vs. Wet Seasons 2015



Wet Season Phytoplankton Community Abundance

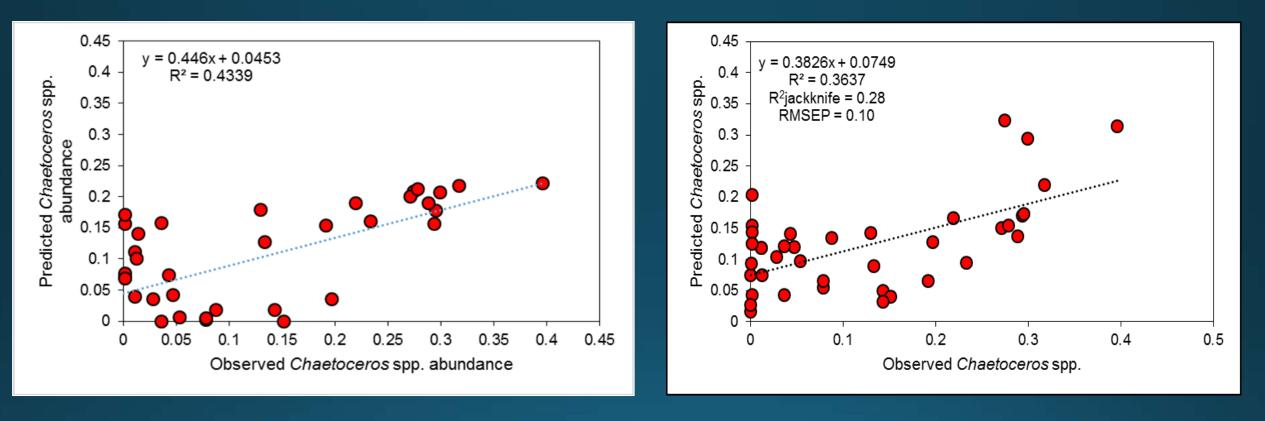
Seasonal Changes In Relative Abundance Of Chaetoceros Spp. At Plankton Sampling Locations (Dry And Wet Seasons 2015).



In Dry Season: abundance <u>significantly</u> higher at saltier sites with lower Si concentration

• In Wet Season: abundance <u>significantly</u> higher at sites with higher Si concentration

Observed Vs. ANN & WAPLS - Predicted Chaetoceros Spp. Abundance



Final Recommendations

- Taxonomic studies of algal communities should be added to the already existing water quality and habitat monitoring programs in the Bay in order to better understand the extent, origin and possible harmful effects of algal blooms & effects of restoration on the Bay's nearshore biota
- Appropriate numeric nutrient criteria should be adopted for water bodies flowing into Biscayne Bay to prevent excess nutrients in nearshore waters, which increases the probability of occurrence of algal blooms
- Well-designed ecological models should be developed for the nearshore areas of the Bay in order to evaluate current and predict future effects of different water management scenarios on the nearshore habitats and biota
- The potential effects of warming climate, extreme weather events, and large-scale climate oscillation patterns (e.g., El Niňo) should be investigated and taken into account during development of a well-crafted water management plan for the Bay.

Acknowledgments











