Ecosystem Restoration and the U.S. Army Corps of Engineers- What does the future hold?

Mindy Simmons USACE Headquarters Senior Policy Advisor Aquatic Ecosystem Restoration Program

19 April 2016



PACIFIC OCEAN




Goals

- Update on USACE Eco Restoration Program and understand our role
- Current portfolio of studies and projects
- Understand how projects and programs compete for limited funding and related challenges
- Discuss future portfolio and role of the USACE
- Get FEEDBACK FROM YOU!!



Who am I??

- Oversee the Corps of Engineers Ecosystem Restoration Program Nationwide (yes, I'm one of those "headquarters people")
- Portland, Oregon native now living in Washington, DC (yes, yikes!)
- Fish biology and civil engineering background (yes, it's weird!)
- Fight for money





Why am I here?

- Minimal USACE presence at NCER in past years, more in 2016
- Update community on USACE ecosystem restoration activities
- Opportunity to interface with USACE staff and our partners
- Get feedback from the restoration community

BUILDING STRONG



Environmental Roles of the Corps

Remediating prior environmental damage

Improving environmental quality degraded by prior Federal actions

Holding the environmental line



Reducing environmental impacts of actions and preserving environmental quality as the Nation continues to grow and mature

Contributing to resiliency and sustainability

Ecosystem restoration, extensive research program, Environmental Operating Principles






USACE Definition of Ecosystem Restoration

 "The objective of ecosystem restoration is to restore degraded ecosystem structure, function, and dynamic processes to a less degraded, more natural condition."





BUILDING STRONG



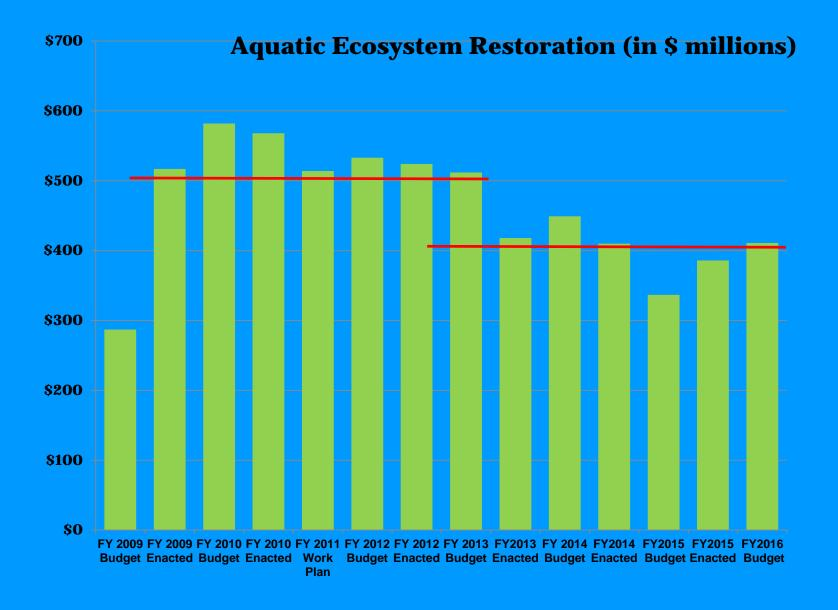
Ecosystem Restoration

Priority Ecosystems: California Bay-Delta Chesapeake Bay Everglades Great Lakes Gulf Coast

Key Watersheds: Columbia River Puget Sound Upper Mississippi Missouri Rivers







South Florida Ecosystem Restoration Program (Everglades)

\$60-\$120M annual budget













South Florida Ecosystem Restoration Program (Everglades)

- Large-scale, watershed project area
 - Over 18,000 square miles
- Intense stakeholder interest
- Competing interests
- Complexity of problems
- Conflicting agency responsibilities

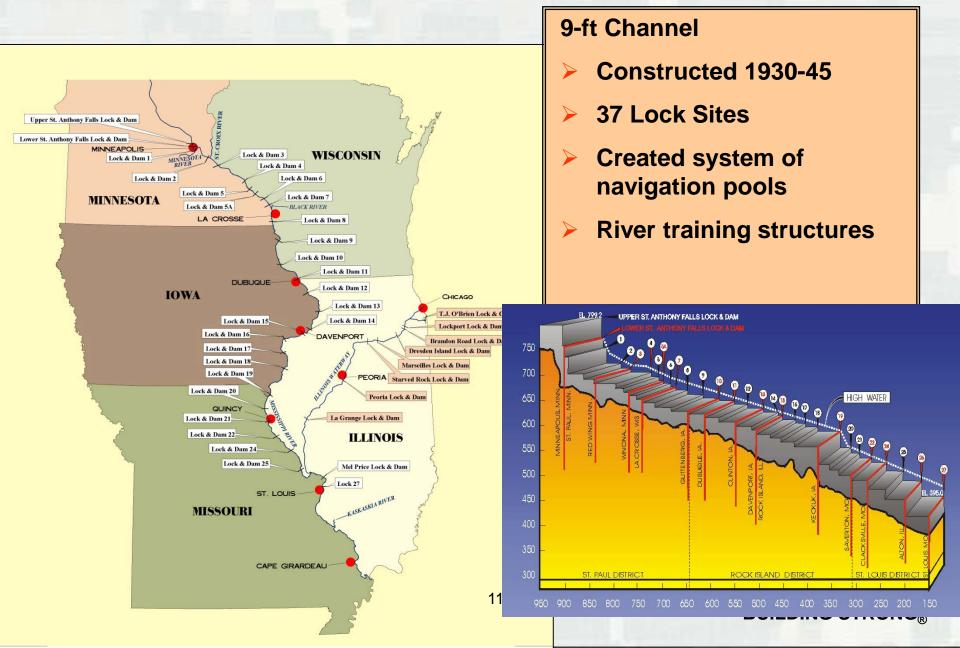


INTRODUCTION TO EVERGLADES RESTORATION





Upper Miss River Navigation System



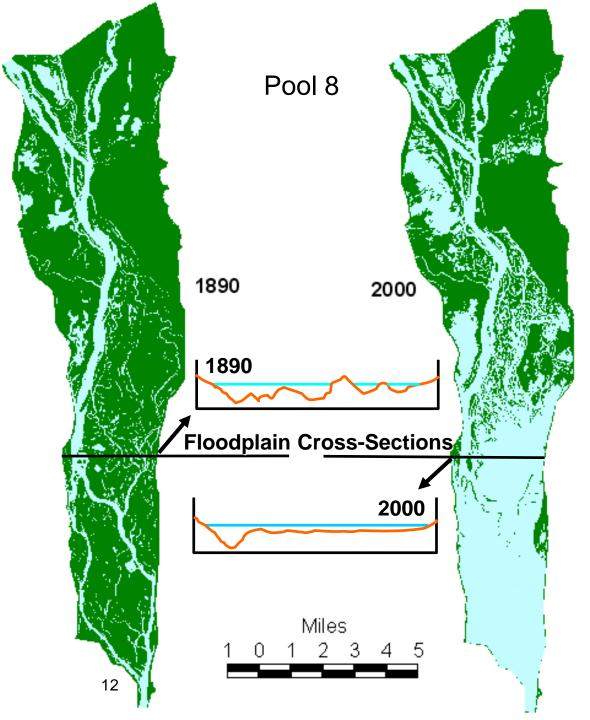
Effects of 9-foot Nav Channel Problems:

- Increased base water elevation
- ≻erosion of islands, etc.
- sedimentation of deep water

Objective:

Address cumulative impacts of an aging ecosystem created by navigation pools, including ongoing effects of maintaining the navigation system.





UPPER MISSISSIPPI RIVER RESTORATION ENVIRONMENTAL MANAGEMENT PROGRAM



Restoring and Monitoring 100,000 ACRES OF AQUATIC HABITAT OVER 25 YEARS













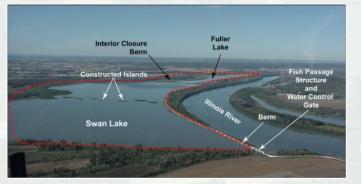


BUILDING STRONG®



Many Different Restoration Tools Needed and Used

















BUILDING STRONG®



Columbia River Basin/Puget Sound Salmon and Lamprey

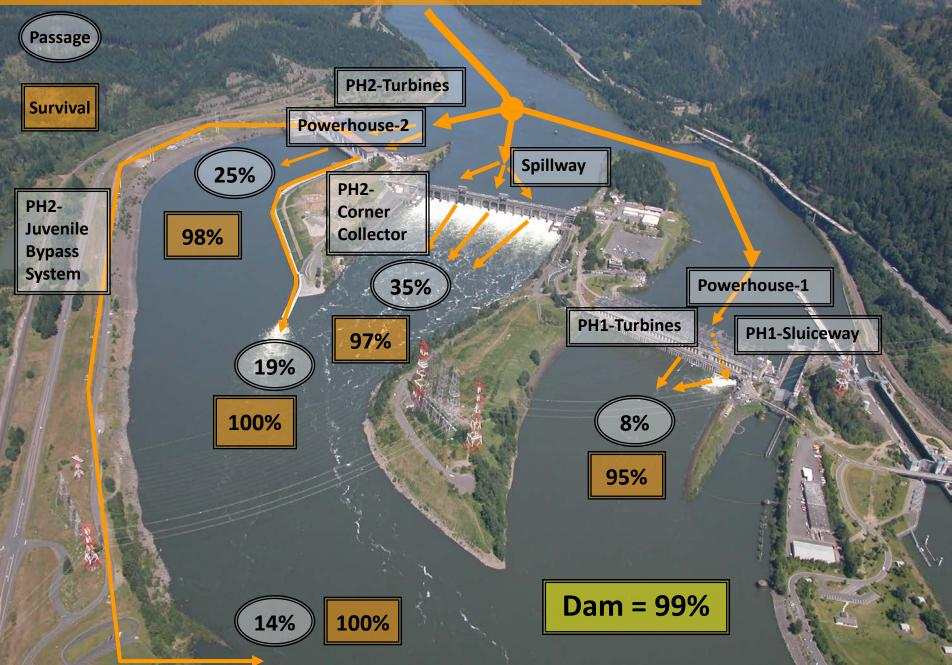
- Mitigation for operation of multi-purpose dams (hydropower, flood risk management, navigation)
- Endangered Species Act/Biological Opinion requirements
- \$70-100M annually



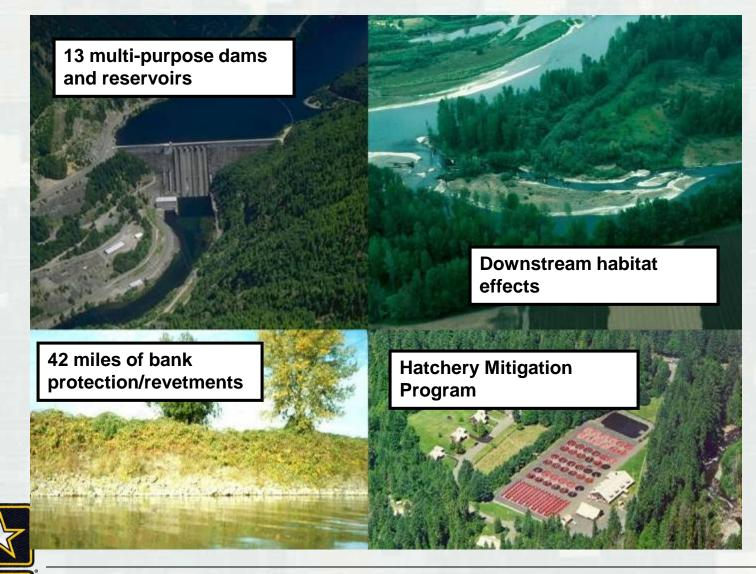




Bonneville Dam: Yearling Chinook Salmon



Willamette Project Biological Opinions



U.S.ARM



Chesapeake Bay- Poplar Island, MD

Poplar Island, MD

- Winner of ASCE 2015 Innovation in Sustainable Engineering Award
- Located in upper-middle Chesapeake Bay
- Beneficial use of dredged material
- Dredged material will restore 1,715 acres of remote island habitat
- 68 million cubic yards of dredged material to restore island habitat





Typical Corps Project Phases

- Study (develop a plan) with a non-Federal costsharing partner
 - Typically a 3-year process, since WRRDA 2014
 - cation Need funding at each step of the Way- funding is appropriated
 - ANNUALLY
- Pre-construction Engineering and Design
- Construction



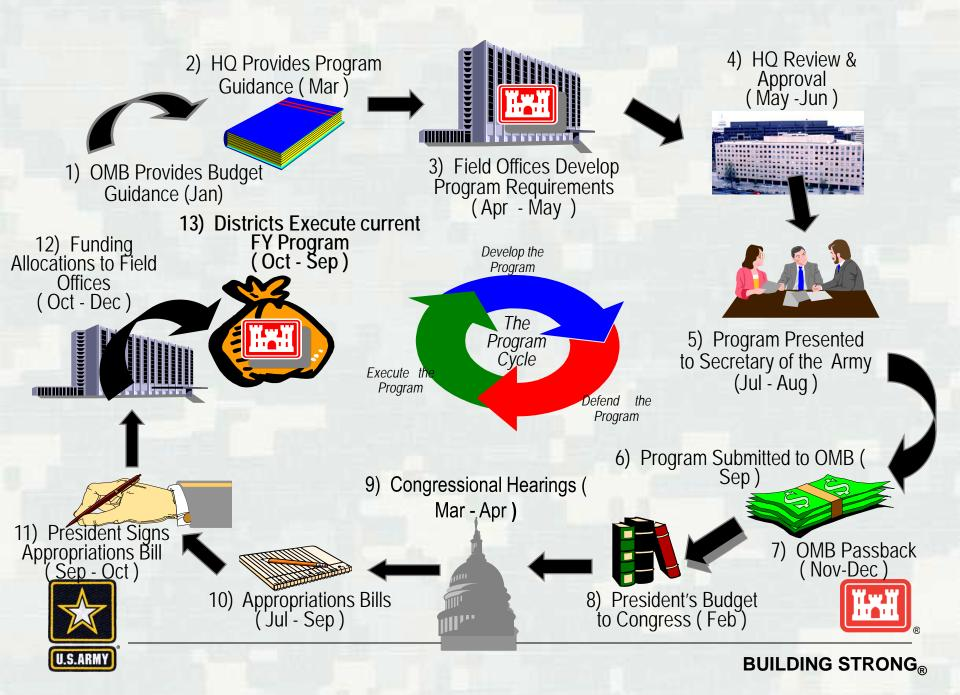


Current AER Budget Criteria

Performance Criteria	Maximum Score	Description
Habitat Scarcity	25	Regional or national scarcity of the habitat type
Connectivity	25	Extent to which organismal movement is improved or a critical component is added to increase biodiversity
Special Species Status	10	Provides significant contribution to a key life requisite in the potential range of a listed species
Hydrologic Character	20	Refers to the timing, magnitude, duration, frequency, and rates of change of aquatic systems
Geomorphic Condition	20	Establishment of suitable structure and set of physical processes for successful restoration
Self-sustaining	20	Applies to advanced phases, goal of project to be self- sustaining
Plan Recognition	10	Recognizes Corps ecosystem restoration projects that contribute to watershed or basin plans as emphasized in the "Civil Works Strategic Plan"
TOTAL	130	Maximum potential score

U.S.ARM





Challenges

- Limited funding
- Compete with large, nationally significant projects that have clear, quantifiable benefits, described in a benefit-to-cost ratio (BCR)
 - Navigation benefits (tonnage, transportation rate savings)
 - Flood damage reduction/life safety





Challenges

- Difficult to communicate benefits of ecosystem restoration in a way that resonates with the public and demonstrates national significance
- Potential for using Ecosystem Goods and Services, but not ripe
- Irony- USACE has unique skill set to accomplish large-scale ecosystem restoration, but these often require large investments in a time of scarce resources



Need Support from Administration and Congress

- No major USACE project can move to the construction phase unless "approved" by the Administration (i.e., Office of Management and Budget/OMB)
- No clear position on their criteria
- Result
 - unconstructed projects
 - Uncertainty about future projects





BUILDING STRONG®

What is the Corps' role in Restoration?

- No clear answer
- Recommendations from the Chief of Engineers' Environmental Advisory Board
 - Past Federal role in creating the problem
 - Use ecosystem approach
 - Focus on modification of hydrologic and geomorphic processes (i.e., unique engineering skills)
 - Create sustainable benefits






Future of the USACE Restoration Program- look at new studies/projects

- Modifying existing infrastructure
 - Fish passage at USACE-owned facilities (e.g., Mud Mountain Dam)
 - Removal/alteration of structures that no longer meet authorized purpose (e.g., an old lock or navigation channel)
 - Savannah River Below Augusta





Environmental Flows from Corps Dams-Sustainable Rivers Project



Improving the Health and Life of Rivers

Enhancing Economies

Benefiting Rivers, Communities and the Nation



Nature 🍓

- Partnership between Corps of Engineers and The Nature Conservancy on ecosystem restoration
 - More than a decade of collaboration
 - Project types include:
 - adaptive reservoir management
 - stream restoration
 - wetland restoration
 - river-floodplain reconnection
 - coastal wetland restoration
 - oyster bed restoration
 - dam removal



Future of the USACE Restoration Program- look at new studies/projects

Urban Restoration??

- Los Angeles River Ecosystem Restoration
- Proctor Creek, GA (Atlanta)
- Denver County, CO
- San Antonio- Mission Reach, NM
 - Constructed by the sponsor






BUILDING STRONG®

L.A. River Ecosystem- Recommended Plan

Reach 7 – Arroyo Seco Tributary Confluence Restoration



Future of the USACE Restoration Program- look at new studies/projects

Multiple Purpose??

Three Rivers, Arkansas (stop a headcut to preserve a navigation channel and restore bottomland hardwood forests)

 South San Francisco Bay Shoreline (Ecosystem Restoration and Coastal Storm Damage Reduction)





RECOMMENDED PLAN OVERVIEW

- Flood Risk Management (FRM)
 - 4-mile long levee, 15.2' NAVD 88 between existing FRM features
 - Manages risk for population of ~3,500, ~1,100 structures, & regional wastewater facility
- Ecosystem Restoration
 - 2,900 acres of former salt ponds

Recreation

 Provides key connections to San Francisco Bay Trail & viewpoints

Total Project First Cost

\$174 million (Oct 2015 Price Level)

FRM BCR (@3.375%) SLC Low: 4.2 SLC Intermediate: 5.3 SLC High: 9.4

Ecosystem Restoration 48,308 AAHU; 2,900 acres Monitoring/Adaptive Management

Recreation BCR (@3.375%) 1.1

Levee

- Ecotone (transitional habitat)
- Tidal Marsh Restoration
- Union Pacific Railroad Flood Gate/Pedestrian Bridge
- 2 Artesian Slough Tide Gate/Pedestrian Bridge



South San Francisco Bay Shoreline Recommended Plan

31






BUILDING STRONG®

Engineering With Nature





...the intentional alignment of natural and engineering processes to efficiently and sustainably deliver economic, environmental and social benefits through collaborative processes.

- Science and engineering that produces operational efficiencies
- Using natural process to maximum benefit

Social

Sustainable

Viable

BUILDING STRONG

Equitable

Economic

Acceptable

Environment

- Expanding the benefits provided by projects
- Science-based collaboration



Natural & Nature-Based Infrastructure

GENERAL COASTAL RISK REDUCTION PERFORMANCE FACTORS: STORM INTENSITY, TRACK, AND FORWARD SPEED; SURROUNDING LOCAL BATHYMETRY AND TOPOGRAPHY



Dunes and Beaches

Benefits/Processes Breaking of offshore waves Attenuation of wave energy Slow inland water transfer

Performance Factors Berm height and width Beach slope Sediment grain size and supply Dune height, crest, and width Vegetated Features Benefits/Processes Breaking of offshore waves Attenuation of wave energy Slow inland water transfer Increased infiltration Performance Factors

Marsh, wetland, or SAV elevation and continuity Vegetation type

and density

Oyster and Coral Reefs

Benefits/Processes Breaking of offshore waves

> Attenuation of wave energy Slow inland water transfer

Performance Factors Reef width, elevation, and roughness Islands Benefits/Processes Wave attenuation

Barrier

and/or dissipation Sediment stabilization

Performance Factors Island elevation, length, and width Land cover Breach susceptibility Proximity to mainland shore

Maritime Forests/Shrub Communities

Benefits/Processes Wave attenuation and/or dissipation Shoreline erosion stabilization Soil retention

Performance Factors Vegetation height and density Forest dimension Sediment composition Platform elevation

Presence of vegetation

ECOSYSTEM RESTORATION RESEARCH

- Maximize Value of the Corps' Aquatic Ecosystem Restoration Program
- Ensure Ecological Integrity and Sustainability of Restoration Projects
- Improve Capabilities to Design and Implement Restoration in Urban Settings
- Enhance Resilience and Reliability of Ecosystem Restoration
- Impact and Relationship of Species (T&E and Invasive) on Ecosystem Restoration

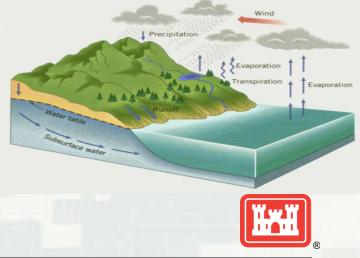












BUILDING STRONG®

Integrated Water Resources Management?

Integrated Water Resources Management (IWRM) is the overarching strategy in the our Strategic Plan. IWRM encourages:

- ✓ A holistic focus
- Coordinated development and management of water and related resources

SOUTHWEST COMPRETIVISION MATERIAL OR LAND MATERIAL OR LAN

 Considers economic benefits, ecosystem quality, and health and public safety

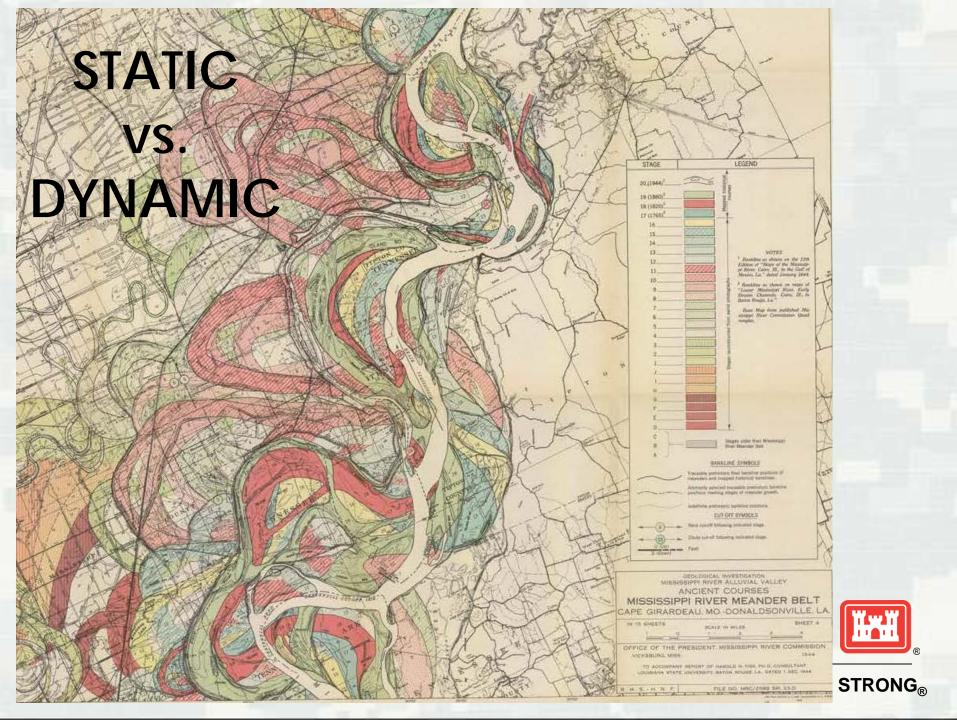




BUILDING STRONG®

RSHED ASSESSA

to Inform Actions



STATIC

VS.

DYNAMIC

H-H



Slages Lifes from Micourters

BANKLINE

IS THIS SUSTAINABLE?

Climate change??

A CONTRACTOR SYMBOLS





Fundamental Tenets of Sustainability

- A systems approach is requisite, not optional.
- Intergenerational heritage is our focus.
- Society and the environment are "a part of, not apart from" economic outcomes.
- Sustainable systems are resilient to disturbances.
- The process for decision making influences the outcome.
- Individual choices matter.
- The only certainty is change.





Summary

- Corps portfolio of projects is changing- largescale??
- Need better methods to describe benefits of our ecosystem restoration projects AND other project benefits
- Integrated Water Resources Management
 - Collaborate with other agencies, take a more holistic approach
- Transition towards true sustainability
- We want YOUR feedback!!





Mindy Simmons 202-761-4127 Mindy.M.Simmons@usace.army.mil



PACIFIC OCEAN FR

ICISCO BA



Environmental Operating Principles (per Environmental Advisory Board, 2013) Foster sustainability as a way of life throughout the organization. Proactively consider environmental consequences of all Corps activities and act accordingly. Create mutually supporting economic and environmentally sustainable solutions. **Continue to meet our corporate responsibility and** accountability under the law for activities undertaken by the **Corps**, which may impact human and natural environments. Consider the environment in employing a risk management and systems approach throughout the life cycles of projects and programs. Leverage scientific, economic and social knowledge to

understand the environmental context and effects of Corps actions in a collaborative manner.

 Employ an open, transparent process that respects views of individuals and groups interested in Corps activities.

Combating Invasive Species

Impacts

- International \$1.4 Trillion in damages (2008 GISP/Cornell Univ.)
- National \$138 Billion in damages (2006 -Cornell Univ.)
- In addition to economic damages, 2nd leading cause of decline in T&E Species!

Cost

 USACE – IN FY14, the Corps spent roughly \$145 million on management of invasive species (NISC Report)

