

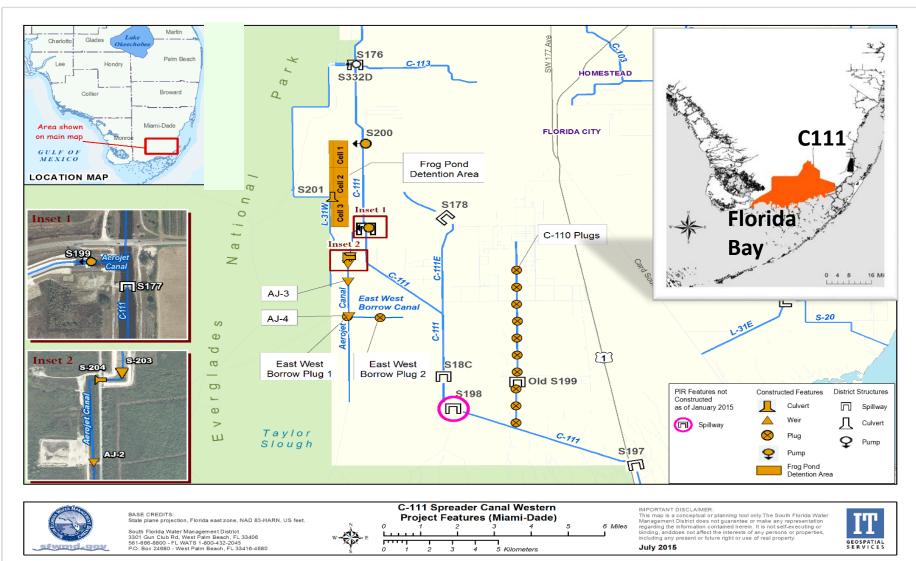
C-111 Spreader Canal Project

Christopher J. Madden
SFWMD
Applied Science
NCER
April 19, 2016

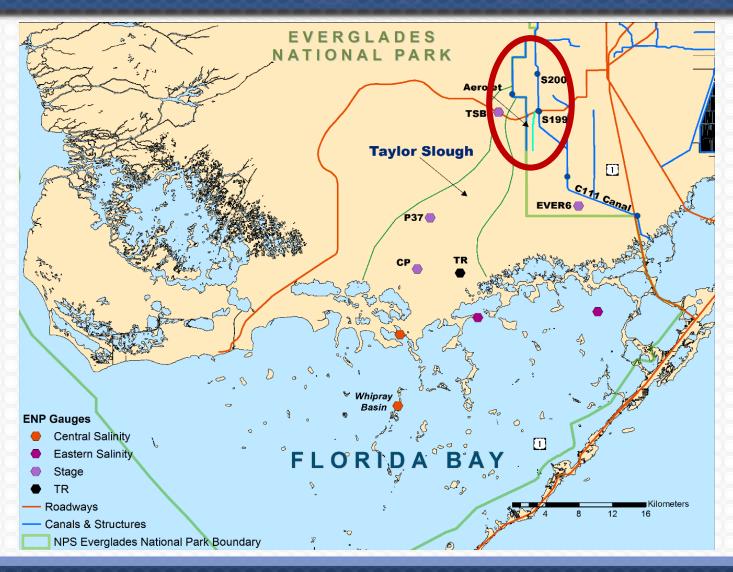
C-111 Project Objectives

- Improve hydroperiods and hydropatterns in the southern Everglades
- Restore the quantity, timing, and distribution of water delivered to Florida Bay via Taylor Slough
- Improve coastal zone salinities in Florida Bay
- Ecosystem to follow

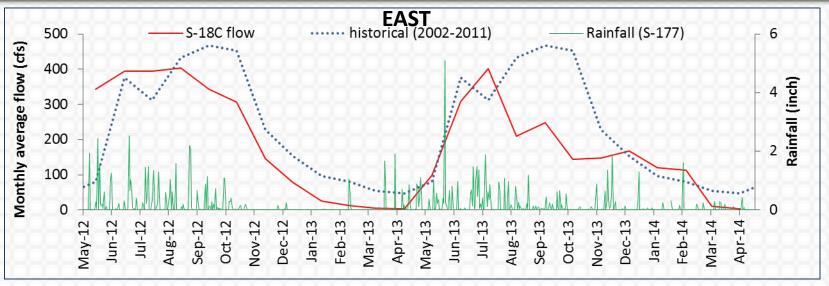
C-111 Project Features

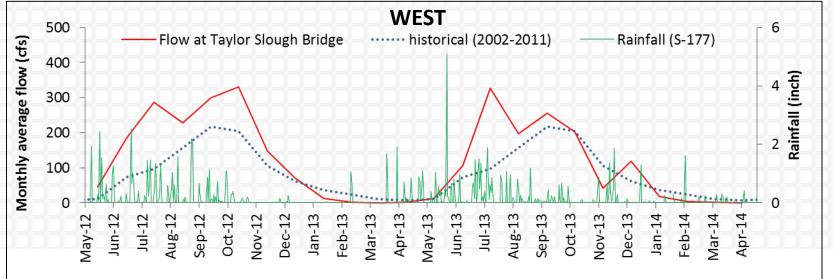


Project in Relation to Florida Bay



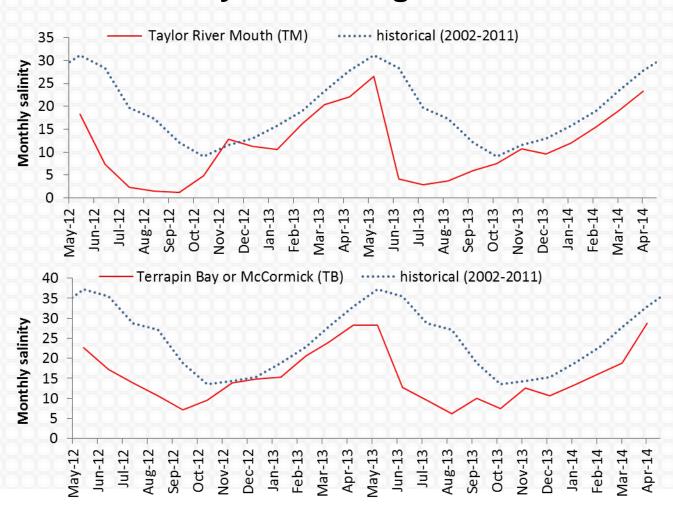
Hydrometeorological Monitoring Monitoring Results - Flow



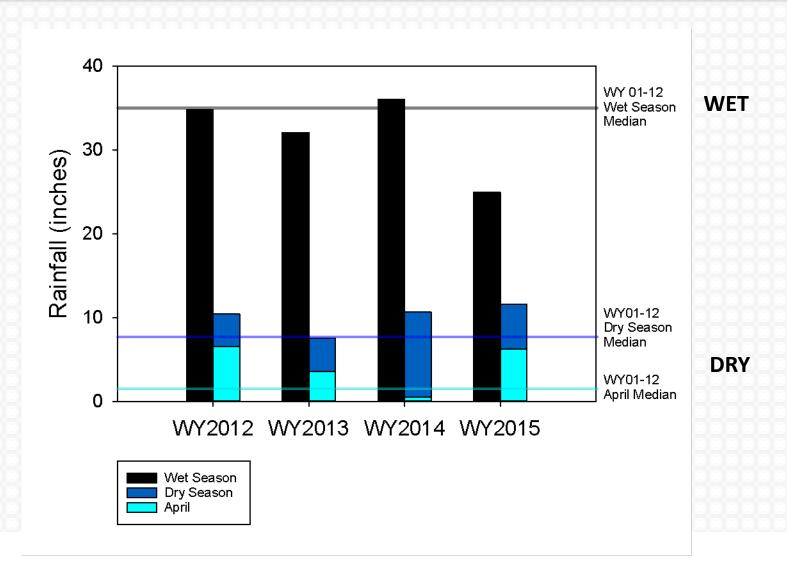


Ecological Monitoring

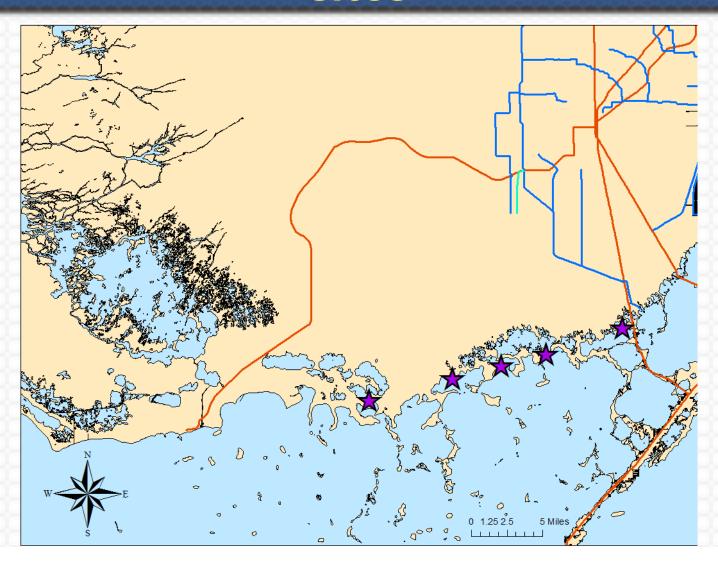
Salinity Monitoring Results



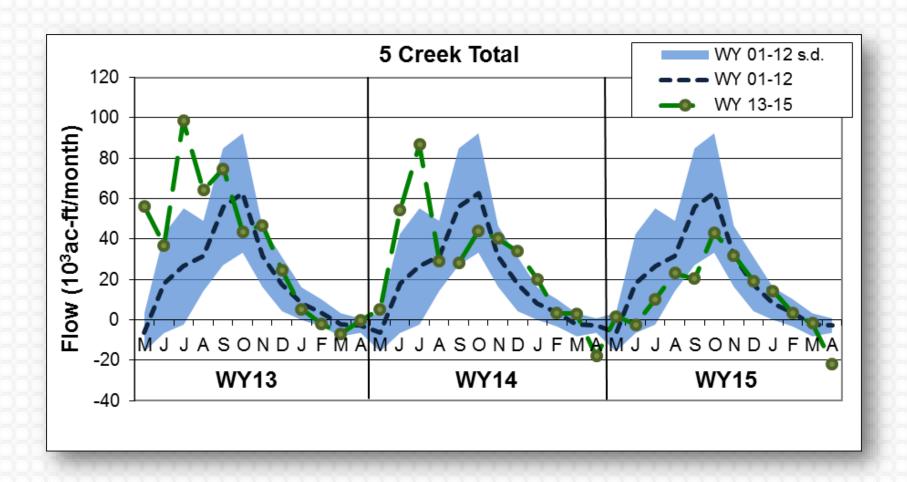
Rainfall in the Project Area



USGS Creek stage, discharge, and salinity sites

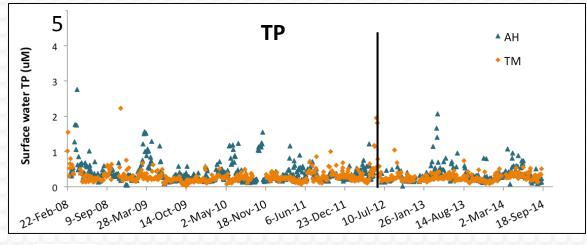


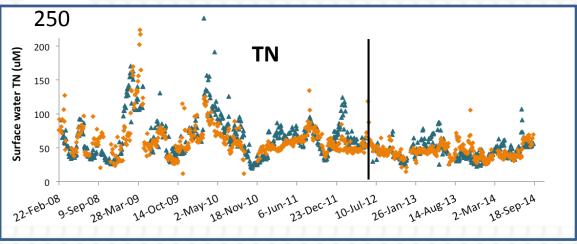
Discharge to Florida Bay



Mark Zucker

TP & TN at Downstream Discharge Sites





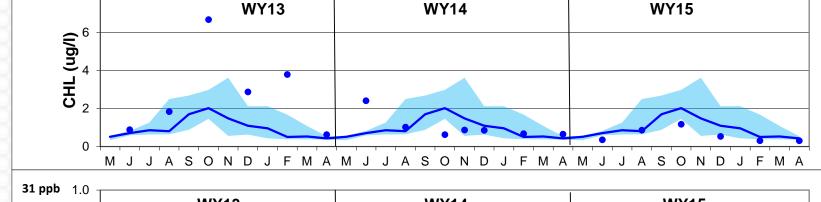


Tiffany Troxler

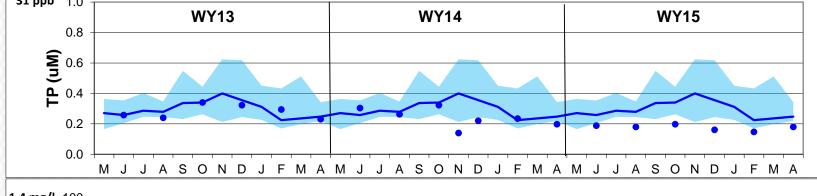
Chla, TP & TN at Coastal Water Quality Monitoring Sites

Chl a
POR Median:
WY2001-2012

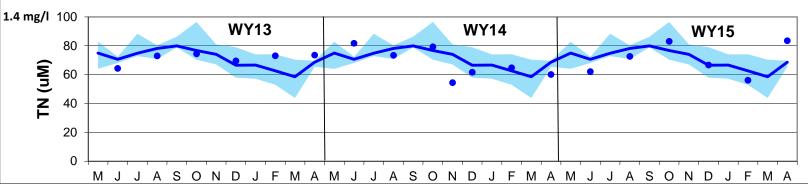
8



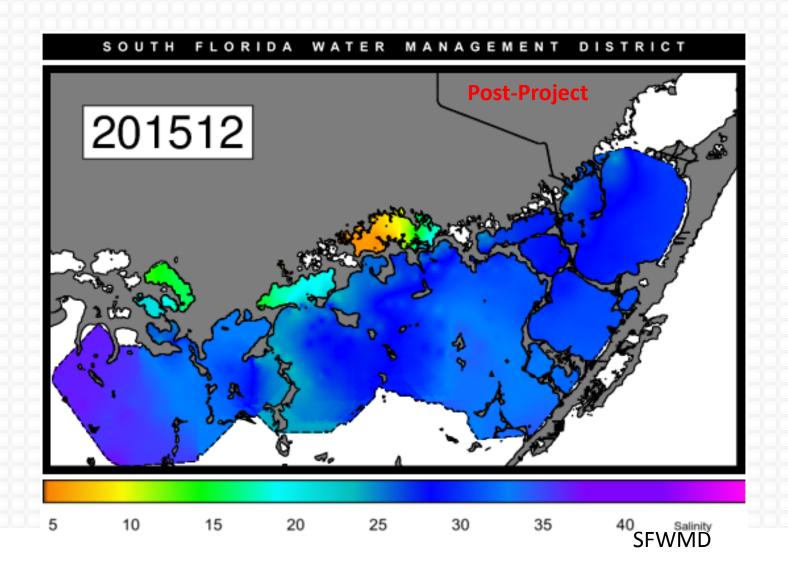
TP
POR Median:
WY2001-2012



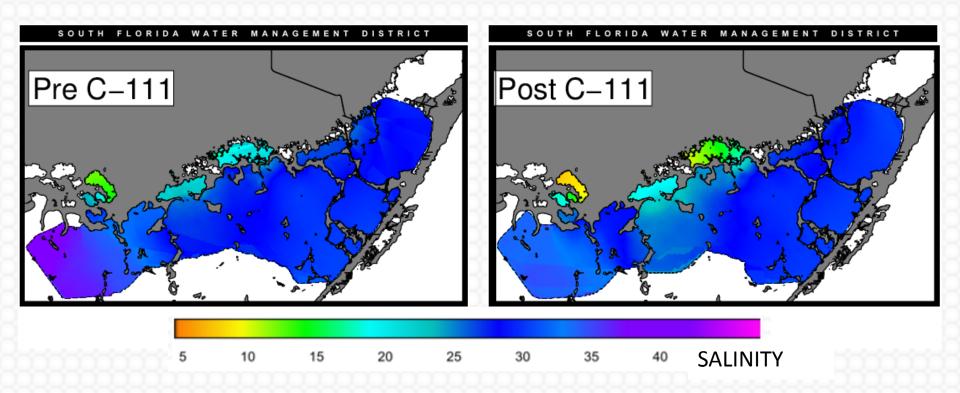
TN POR Median: WY2009-2012



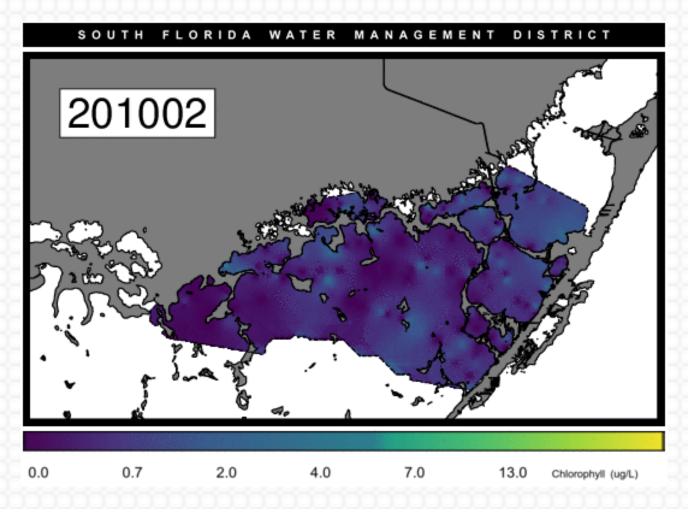
Dataflow Mapping - Salinity



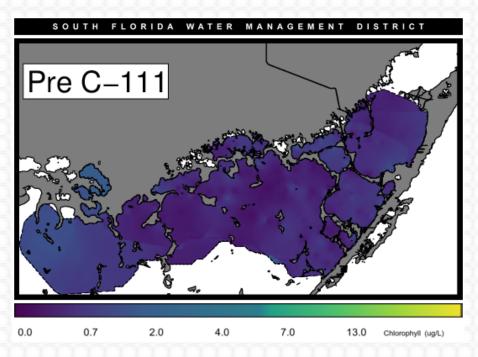
Pre-Post Salinity

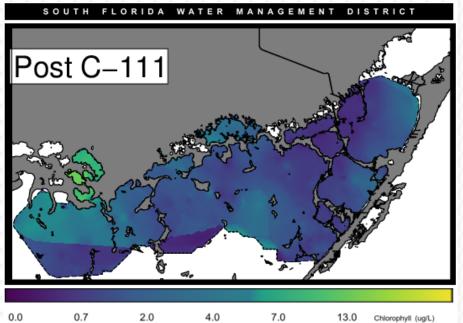


Dataflow Mapping - Chlorophyll



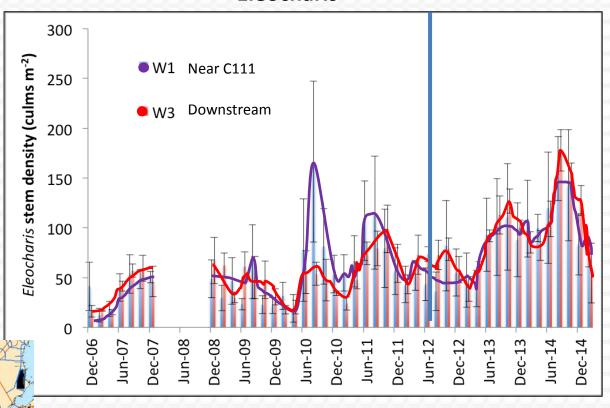
Pre-Post Chlorophyll





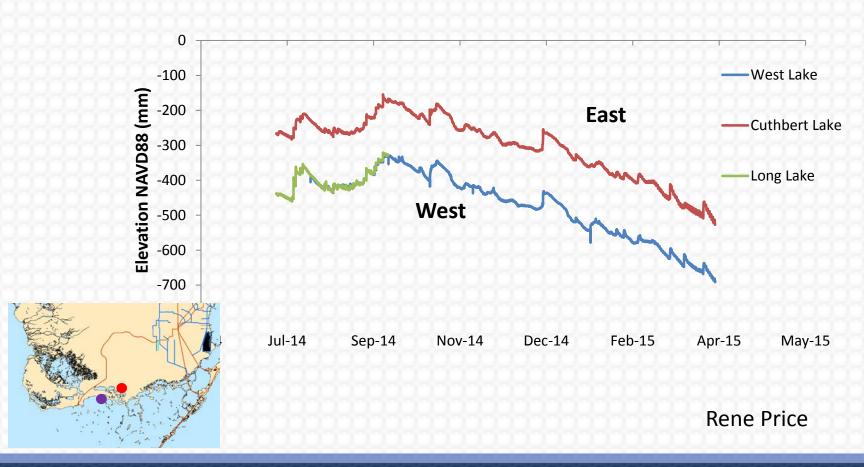
Emergent Macrophyte Vegetation: C-111 Basin

Eleocharis

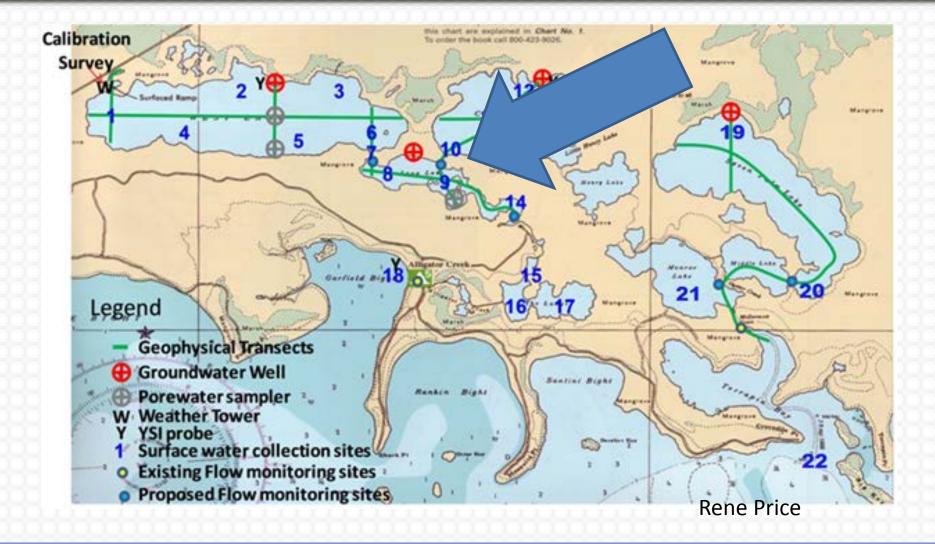


Groundwater Elevation Western Slough

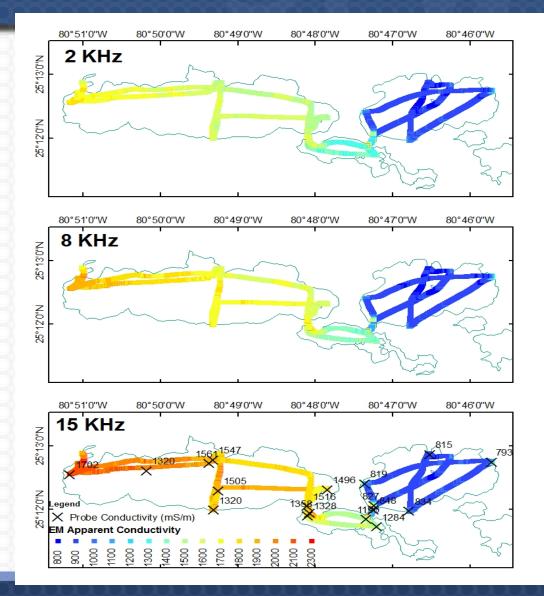
Groundwater Elevation



Lakes Hydrology



Surface and Groundwater Salinity

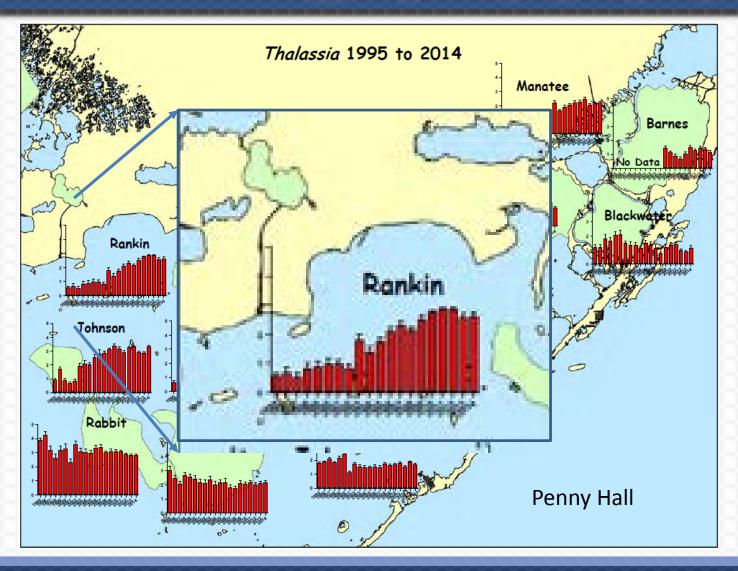


Groundwater

Surface water

Dean Whitman

Benthic Macrophyte Vegetation: Florida Bay



Summary

- Hydrologic and salinity effects show positive trends based on the limited data set
- No apparent nutrient enrichment attributable to the project
- Flows from C-111 project toward the southwest indicate positive directionality for enhancing flow into central Florida Bay
- The ecological effects are complicated by both natural variability and multiple stressor responses

SOUTH FLORIDA WATER MANAGEMENT DISTRICT

Questions

