### FLORIDA WATER MANAGEMENT SOUTH DISTRICT

# **OBJECT-ORIENTED CLASSIFICATION OF WETLAND VEGETATION: MAPPING** FASTER ON A BUDGET ON THE KISSIMMEE RIVER FLOODPLAIN LAWRENCE SPENCER, PH.D.

SOUTH FLORIDA WATER MANAGEMENT DISTRICT, WEST PALM BEACH, FL

**Overview of Object-Oriented Classification:** 

NOI.

-----

TRO

Z

 $\overline{}$ 

Traditional **pixel**-based classification methods (supervised or unsupervised) work on an individual **pixel** level and assign class values to each **pixel** separately based on spectral or other characteristics. **Object**-oriented classification differs from this by joining adjacent pixels with close spectral and textural signatures into "objects." This is known as segmentation, and creates numerous **objects** that can then be classified using a semi-automated procedure for placing each type of **object** into a particular class. Users can change the threshold for



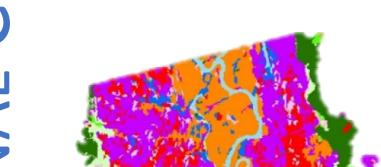
### Field Data Collection: Field crews collected multiple field signatures for each map class throughout the area to be mapped using airboats and helicopters. These samples are to be used for map classification and accuracy assessment.

Accuracy assessment points were assigned randomly and set aside before mapping commenced. Classification points are used throughout the mapping process to assist both human- and machine-made class assignments.




Using Nearest Neighbor classifications, we carry out multiple class separations in this step and create a final map similar to the one shown in Figure 3. This step is used to separate the previously-classified and very diverse Wetland Herbaceous class into **Broadleaf Marsh**, Wet Prairie, Emergent Aquatics, and Miscellaneous Wetland types.

Because of recent changes to the extant floodplain vegetation communities, for the 2015 mapping effort we are attempting to map to a finer scale than that shown in Figure 3, splitting the Wet Prairie class further into several Exotic and Native grass classes.





joining pixels and can also use other numeric attributes such as height, elevation, or NDVI as input signatures for machine-based **object** segmentations. For vegetation classification, segmented **objects** should mimic natural **objects** that can be seen in the images, such as natural populations or groupings of trees, shrubs, or herbs, or water courses.

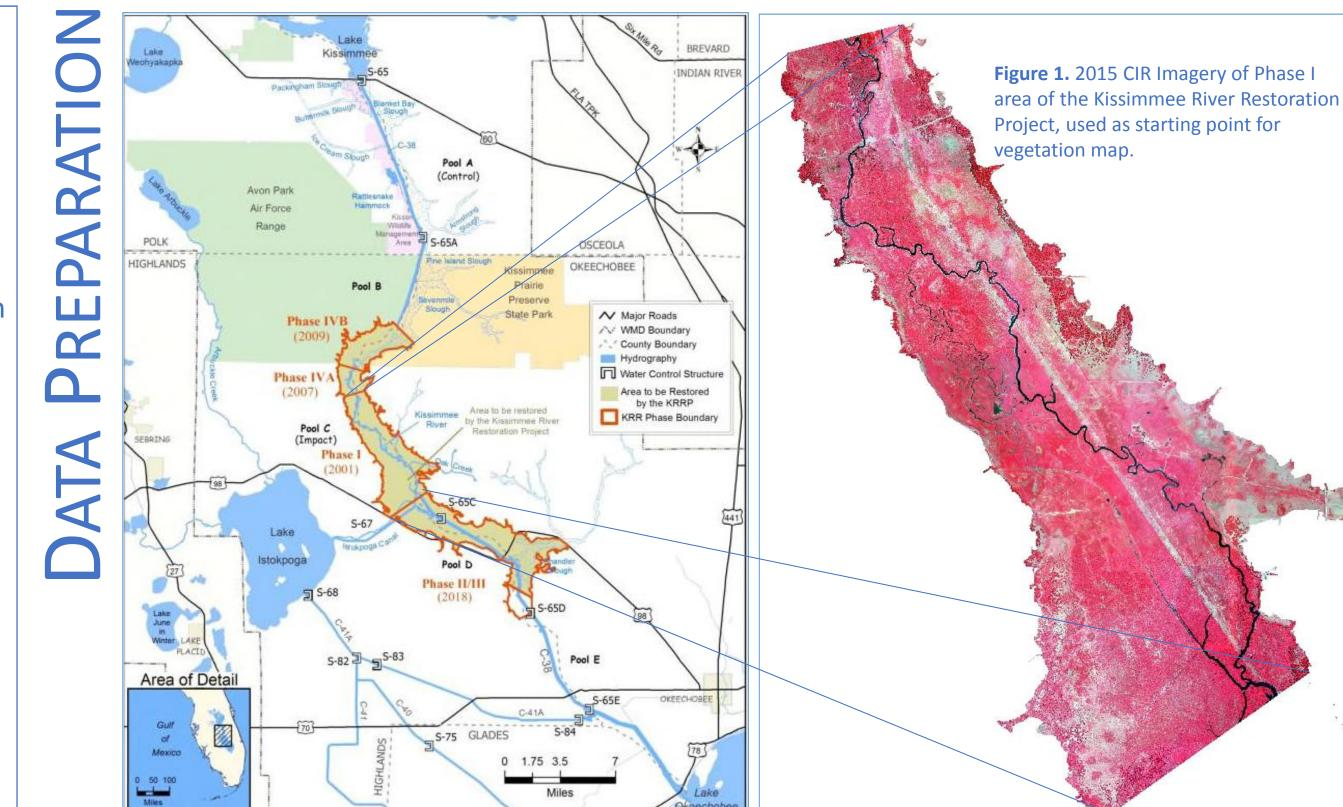




## 2015 KRREP Vegetation Map Aquatic Vegetation Upland Forest roadleaf Marsh Upland Herbaceous iman-made Structures Upland Shrub Miscellaneous Wetlands Wet Prairie Non-vegetated Bare Ground Wetland Forest Wetland Shrub Open Water Figure 3. Proposed 2015 Vegetation Map of Phase I of the Kissimmee River Restoration.

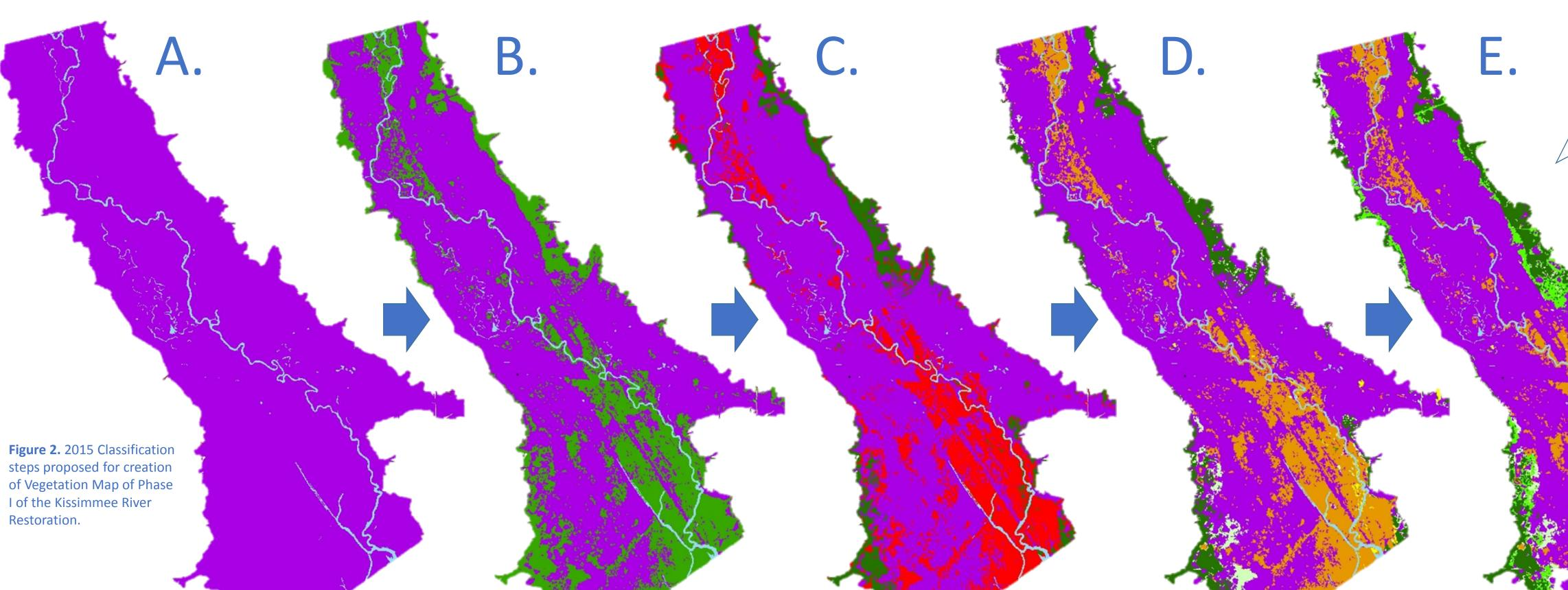
### S O S **2015 Imagery Classification: From** imagery to vegetation map using 0 I objects

SFWMD acquired aerial imagery of the Kissimmee River floodplain in 2015 for the purpose of vegetation mapping (Figure 1). We are carrying out the classification and mapping of vegetation with this imagery using **object-oriented** map classification. This is being done using **Trimble eCognition** software, which allows for iterative model creation and will result in an algorithm that allows for coherent map classification throughout the Phase I area of the Kissimmee River Restoration. Algorithms entail multiple steps, first involving a dichotomous (branched) winnowing of broad classes into narrower classes (e.g., Land into Forest/Shrub vs. Non-woody vegetation, etc.) using threshold values of image characteristics such as brightness, spectral intensity, height, or texture attributes that show difference among these classes. Later steps involve separating finer-scale (community-level) classes using Nearest Neighbor classes based on ground data points collected at the community level.



## **CLASSIFICATION STEPS:**

Starting with a source image (a mosaic of ortho-rectified color infra-red (CIR) images) (Figure 1), we carried out a stepwise separation and classification of vegetation types (Figure 2) based on differences among spectral, texture, and elevation signatures for each class. Each step below from left to right represents a successively more complex map, but within each step, class separation is based on simple dichotomous differences (see box at right):



- A. Unclassified to Land and Water, based on spectral brightness;
- **B. Land to Forest/Shrub** and **Herbaceous** based on height;
- C. Forest/Shrub to Forest and Shrub based on more refined height characteristics;
- D. Forest to Wet and Upland Forest and Shrub to Wet and **Upland Shrub** using elevation and texture characters;
- E. Herbaceous to Wetland and Upland Herbaceous using elevation, texture, and spectral brightness characters.

Overall, this vegetation mapping protocol using object-oriented vegetation Classification algorithms iteratively shows promise for future mapping projects in the Kissimmee Basin. The project has made it clear that one of the most ) important parts of a mapping project such as this is the field verification point collection protocol. It is highly important to collect field data as close to the time of imagery acquisition as possible and that these data be accurate, match the level of detail of the classification scheme, and include enough points to be useful for



561-686-8800 • 1-800-432-2045 • www.sfwmd.gov MAILING ADDRESS: P.O. Box 24680 • West Palm Beach, FL 33416-4680



Conference: National Conference on Ecological Restoration Venue: Marriott Coral Springs, Ft. Lauderdale, FL, April 18-22, 2016