THE IMPORTANCE OF SCIENCE IN COASTAL RESTORATION IN LOUISIANA

Barb Kleiss

USACE, Mississippi Valley Division August 3, 2011



US Army Corps of Engineers BUILDING STRONG_®



LCA S&T Office

- Authorized under WRDA 2007
- Designed to address technical issues encountered by restoration projects and systemwide issues
- Completed approximately 40 reports to date, provided technical assistance to District and State dozens of times
- Currently not supported by State of Louisiana



WETLANDS, STORM SURGES, AND WAVES

"barrier islands and bayous...protected the low-lying coast from hurricanes and flooding."

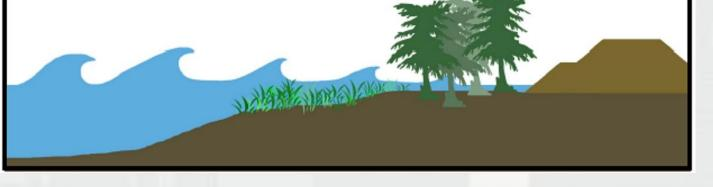


Levee With No Natural Buffer

When a levee is next to open water, the face and the crest of the levee are vulnerable to wave attack. Surge can also overtop the levee, increasing the chance of a levee breach.

Levee Protected by Coastal Wetlands

Waves and surge encounter resistance when they move over marshes and through cypress. This resistance reduces the height of surge and waves and slows the movement of water toward communities. Cypress forests also knock down waves by blocking wind. The wider the wetland buffer, the higher the level of protection.



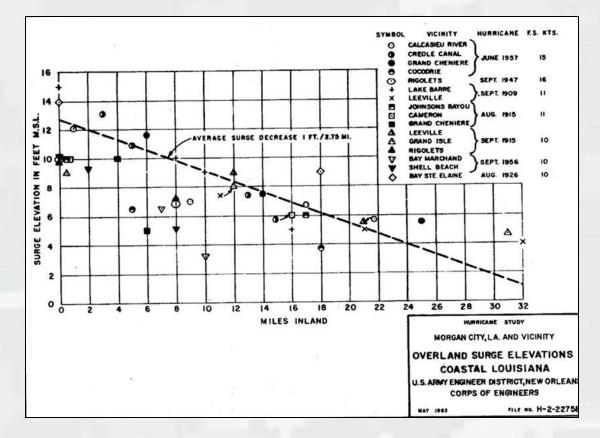


Interaction of Hurricanes and Natural Coastal Features

Mississipp Louisiana "Research is needed to better define the actual role of natural environments in managing surge and waves; rules of thumb are just too inaccurate" –the Interagency Performance Evaluation Team (IPET) Gulf of Mexico

Motivation

Commonly stated "rule of thumb": -1ft per 2.75 mi (USACE 1963)



When grouped by storm/area: -1 ft per 11.4 mi to -1 ft per 1 mi



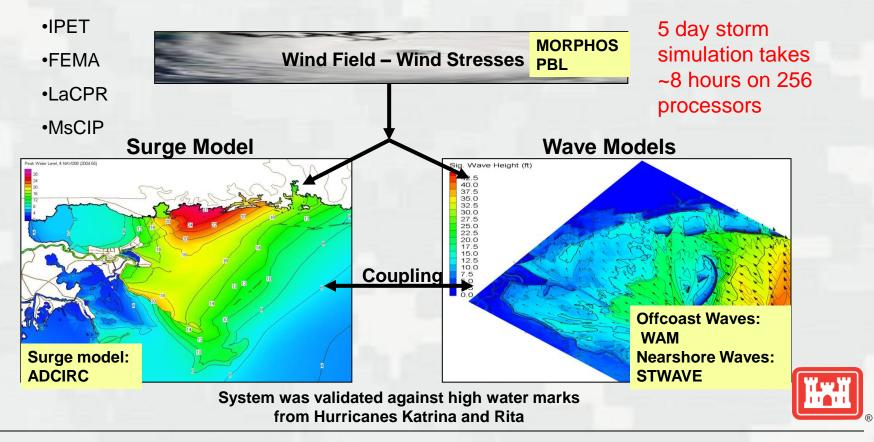
Approach

- High-resolution modeling system is capable of representing complicated coastal landscapes (both engineered and natural features) and simulating all the primary relevant physical processes, including winds, airsea momentum transfer, atmospheric pressure, winddriven waves, river flows, tides, and friction due to land cover.
- Model system is applied to quantify the surge and wave reduction potential of these features and understand how to integrate these features in a holistic storm damage reduction system.



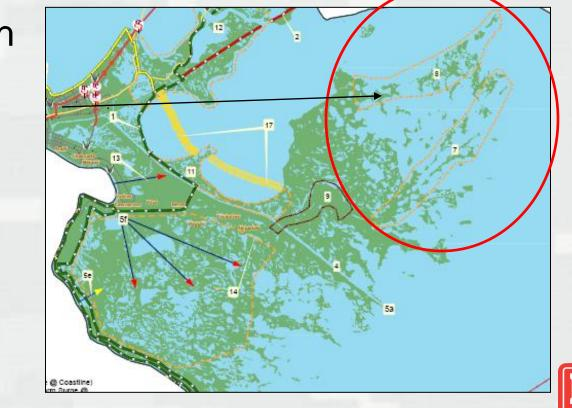
Approach

Application of a high-resolution, integrated numerical modeling system



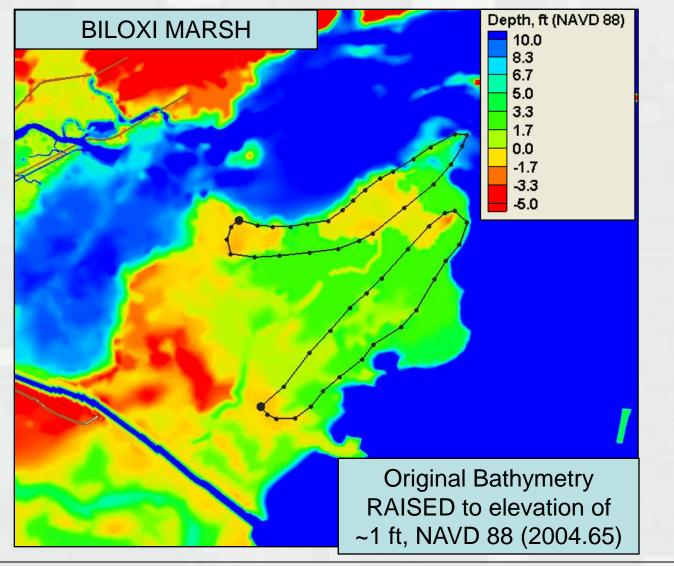
Sensitivity Analysis Bathy/topo & Manning-n

Marsh Restoration/Deterioration



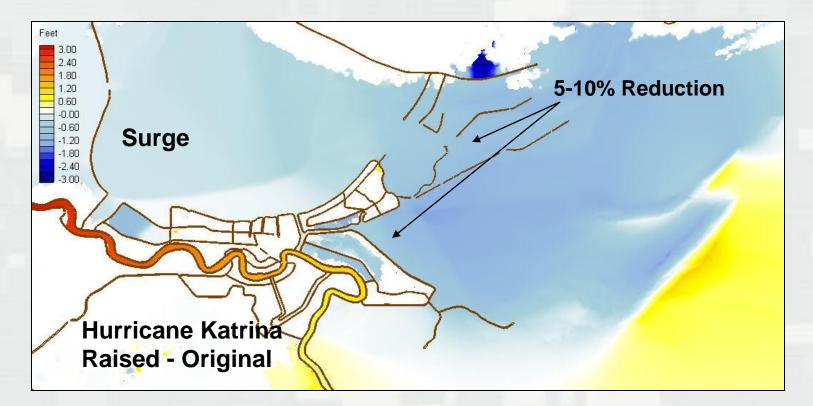
Biloxi Marsh

Biloxi Marsh Restoration



R

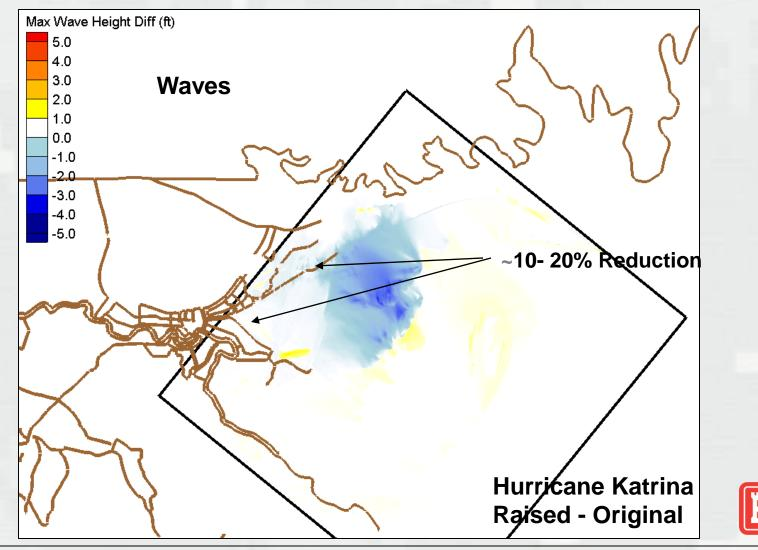
Biloxi Marsh Restoration



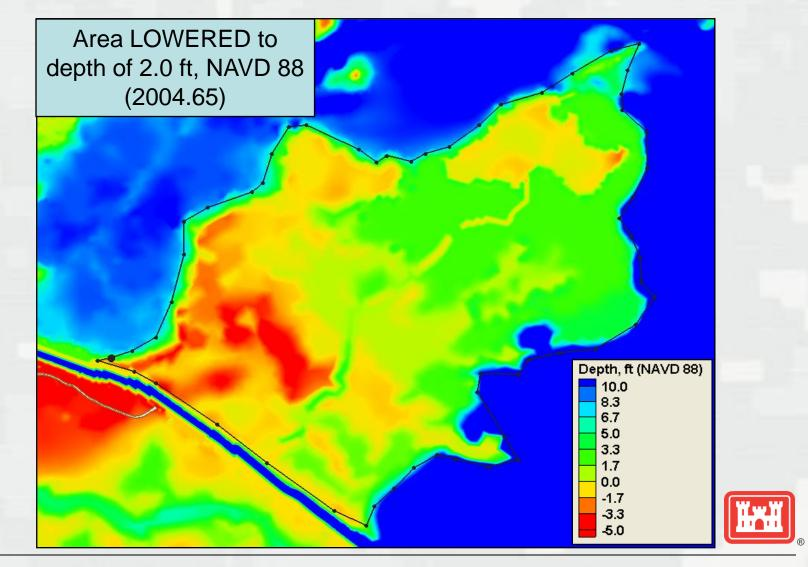
Similar % reduction for storm with half the surge potential of Katrina



Biloxi Marsh Restoration

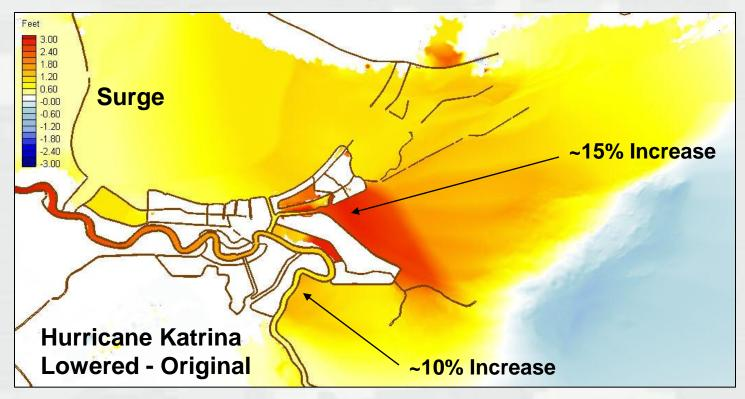


Biloxi Marsh Deterioration



BUILDING STRONG_®

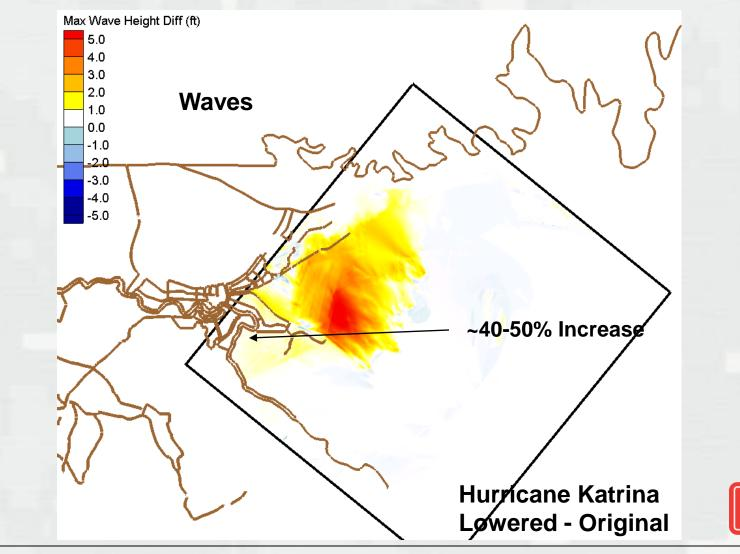
Biloxi Marsh Deterioration



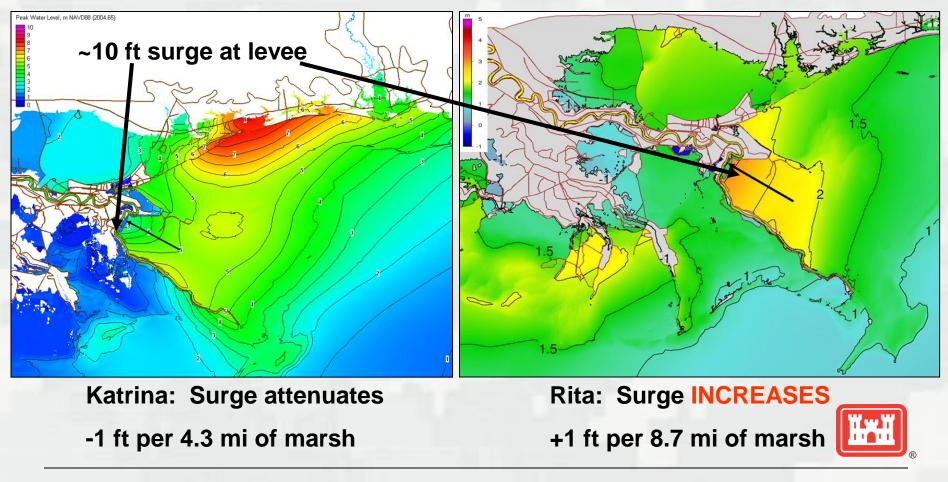
Similar % increase for storm with half the surge potential of Katrina



Biloxi Marsh Deterioration



Results – Peak Surge



BUILDING STRONG_®

Summary

- Analyses of model results indicate that surge attenuation rates estimated by the modeling system are consistent with observations.
- Wetlands do have the potential to reduce surges but is dependent on:
 - Strength and duration of storm forcing:
 - Track
 - Intensity
 - Forward speed
 - Coastal landscape:
 - Surrounding topography/bathymetry
 - Vegetation type
- Results also suggest wetlands reduce wave heights and the magnitude of reduction is sensitive to water depths and the propagation distance across the wetland.
- Numerical models that simulate the relevant physical processes can provide valuable information on how to best integrate wetlands for coastal storm damage reduction.



SEDIMENT LOAD OF THE MISSISSIPPI RIVER

"Today millions of tons of sediment simply vanish off the continental shelf deep in the Gulf of Mexico....the levees limited any chance of recovery...."



BUILDING STRONG_®

Constructing a Sediment Budget for the Mississippi-Atchafalaya River in Louisiana in Support of Coastal Restoration

Mead Allison (University of Texas)

Charlie Demas (USGS Baton Rouge)

Barb Kleiss (LCA Science & Technology Office)

Charlie Little (USACE-ERDC)

Ehab Meselhe (University of Louisiana-Lafayette)

Nancy Powell (USACE-New Orleans)

Thad Pratt (USACE-ERDC)

Brian Vosburg (LA-OCPR)






Louisiana Coastal Area (LCA)





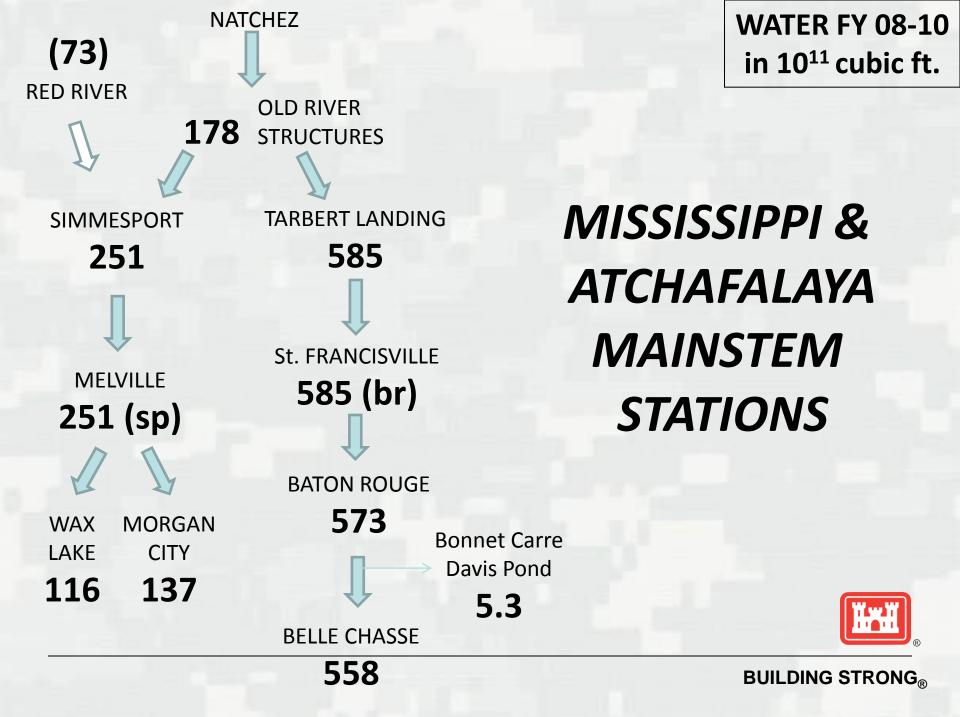


US Army Corps of Engineers ® Engineer Research and Development Center



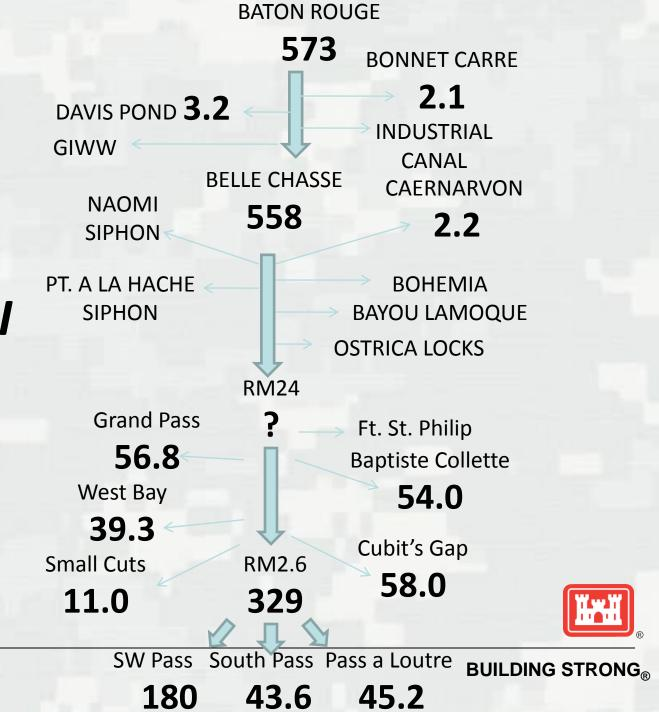




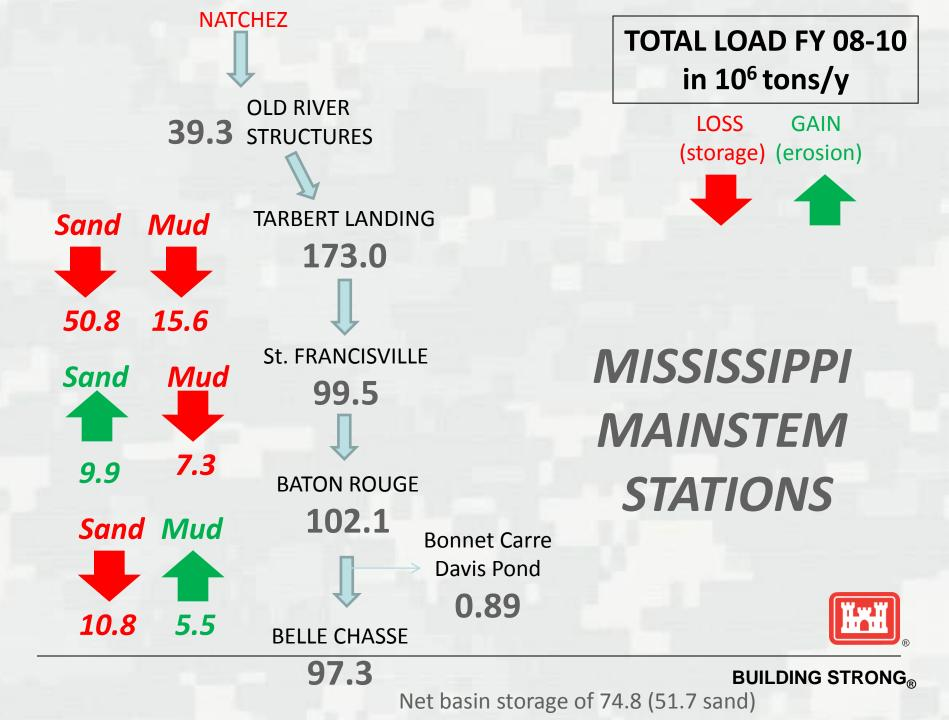


WATER FY 08-10 in 10¹¹ cubic ft.

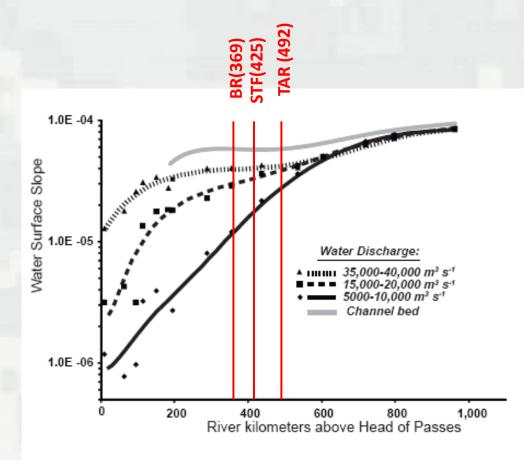
LOWER MISSISSIPPI EXITS



NATCHEZ		TOTAL LOAD FY 08-10		BATON ROUGE	
		in 10 ⁶ tons/y		102.1	BONNET CARRE
RED RIVER 39.3 STRUCTURES		DAVIS POND 0.5 GIWW	53	0.36 INDUSTRIAL CANAL	
SIMMESPORT 49.4	TARBERT LANDING		NAOMI SIPHON	BELLE CHASSE 97.3	CAERNARVON 0.38
Ţ	St. FR		PT. A LA HACHE « SIPHON		BOHEMIA BAYOU LAMOQUE DSTRICA LOCKS
MELVILLE	99.5		RM24		
45.9	DAT		Grand Pass 5.6	?	Ft. St. Philip Baptiste Collette
WAX MORGAN		TON ROUGE	West Bay 4.5	STORAGE	10.3
LAKE CITY 22.6 30.8	DEII	LE CHASSE	Small Cuts 1.1	RM2.6 40.7	Cubit's Gap 4.6
		97.3	SW Pass S 24.3		ss a Loutre JILDING STRONG _® 5.5



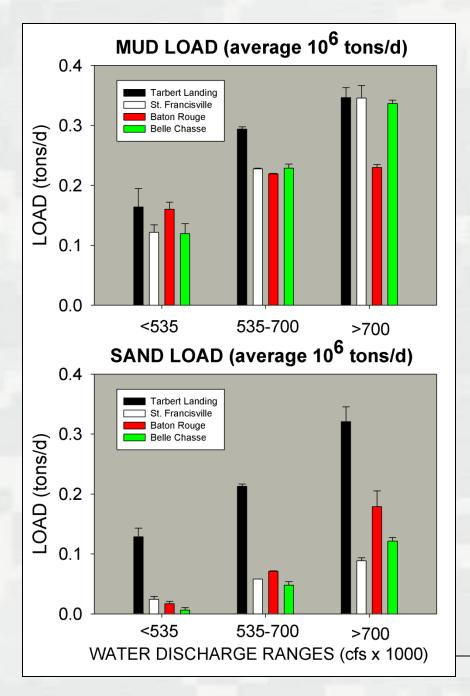
The Tidal Reach: Importance of the "backwater effect"



Surface Slopes Impact:

-river flow velocity-sediment transport stress-flux of bed materials through reach

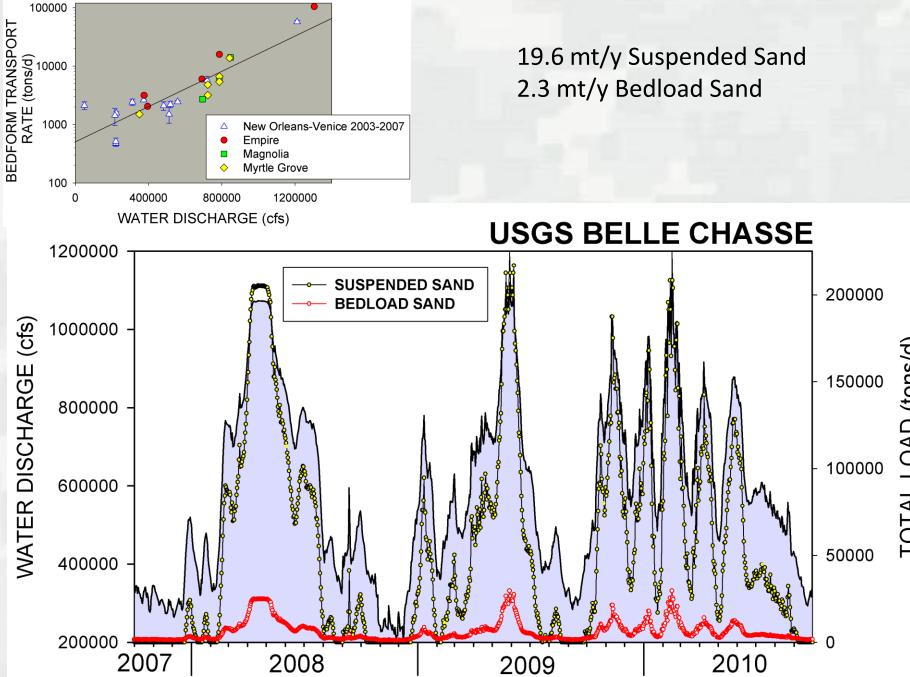
From Nittrouer, Mohrig and Allison, submitted. Sediment transport in the lowermost Mississippi River: effect of non-uniform flow.



Comparison of Suspended Load With Discharge: Mississippi Stations

LOW (less than 535,000 cfs) TRANSITIONAL (535,000-700,000 cfs) HIGH (greater than 700,000 cfs





TOTAL LOAD (tons/d)

Preliminary Conclusions:

- 1. Both Pathways Have Net Storage of Sediment Interannually
 - -Mississippi (channel storage, batture?)
 - -Atchafalaya (channel and overbank storage)
- Significant Portion of Mississippi Discharge at Baton Rouge Exits Channel above HOP -42% water
 -60% sediment (some sand stored in channel)



Preliminary Conclusions:

- 3. Bedload Transport ~12% of the Sand flux
- Hysteresis and Seasonal Bed Storage Concentrate Suspended Flux into Early Freshet Phase
- Re-design of Suspended-Bedload Monitoring System Needed to Support Operation of Future Sediment Diversions



Conclusions

- Understanding the how the "system works" is critical to restoration project success and will still need to be accomplished
- In the future, science issues will have to be incorporated into individual projects
- System-wide or multi-project issues will be difficult to address



