



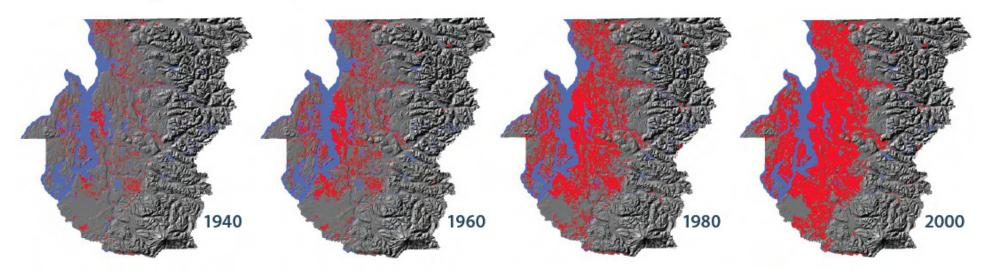






Human Population in the Puget Sound Region

Growth of the Region's Urban Footprint



Source: Urban Ecology Research Lab, University of Washington. Note: Footprint is depicted by parcel boundaries containing development.

1940 - 1 million

2010 - 4.4 million

The Puget Sound we are protecting the waters where Washington lives by conserving critical shores, bays and rivers through local partnerships. NORTH PUGET SOUND AREA ENLARGED The Nature Conservancy of Washington Puget Sound Program Priority Area opulated Area Puget Sound Watershed Boundary The Nature Conservancy



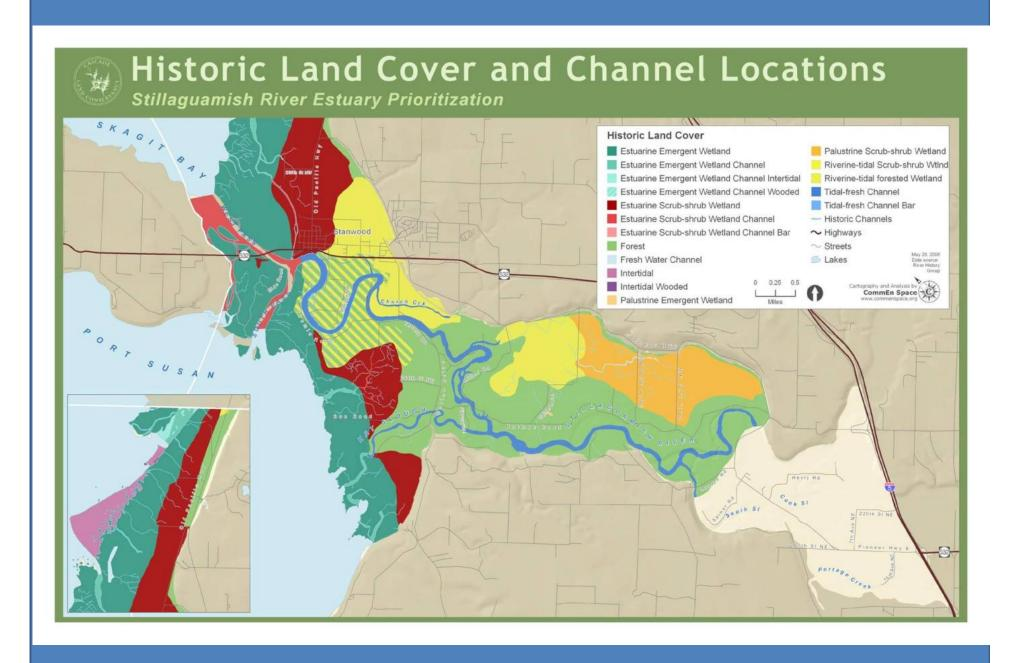
Heritage





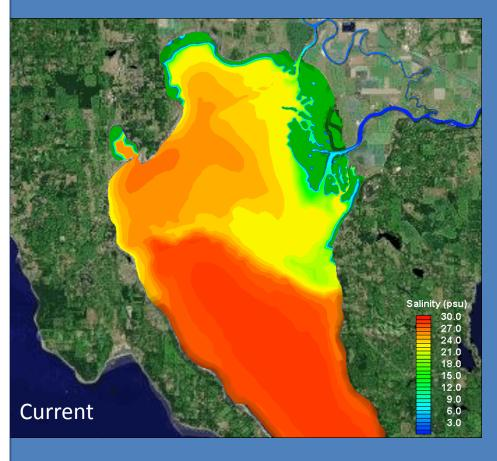


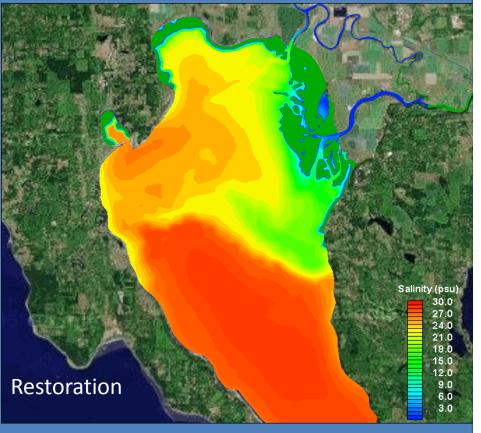


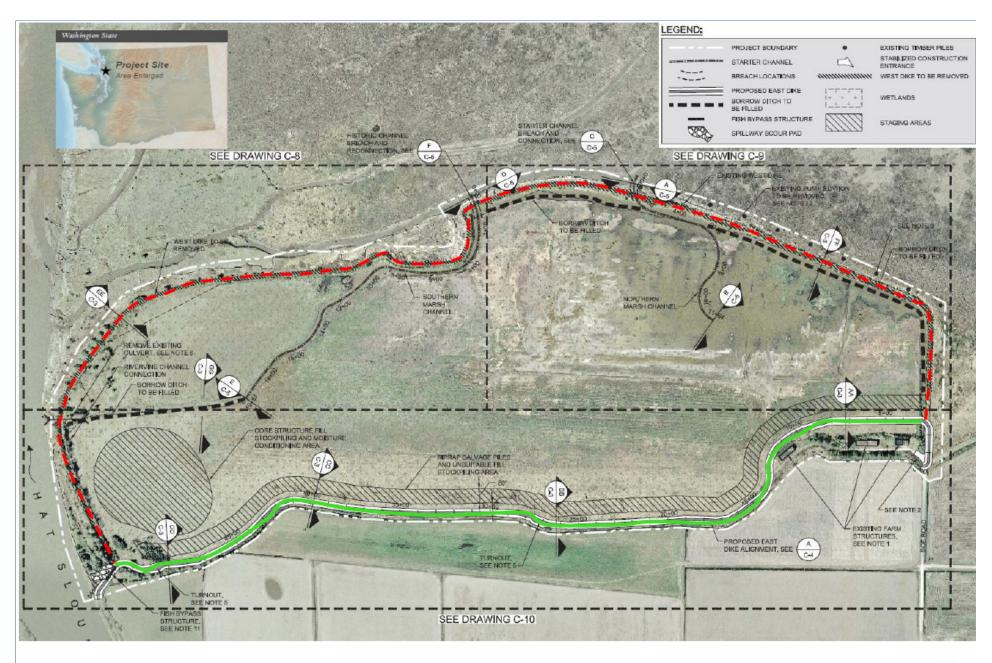




Hydrodynamic Model → Restoration

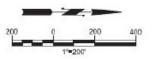






Port Susan Bay Estuary Restoration Restoration Site Map





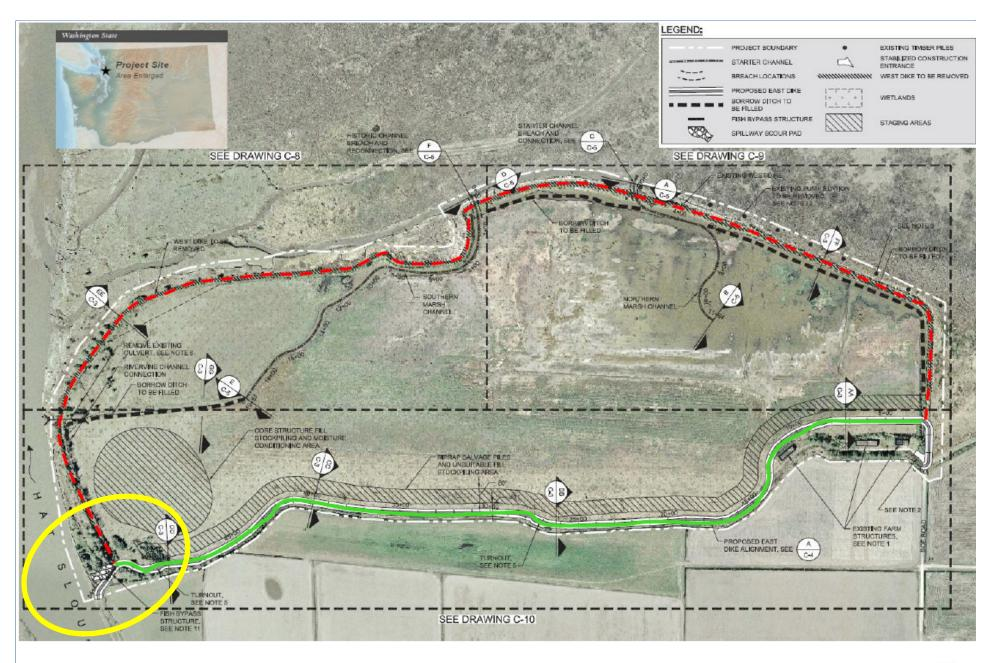


January 7, 2009 Flood

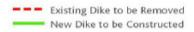


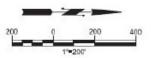
THE WORST FLOODING WILL OCCUR ON THE UPPER SKAGIT ...
STILLAGUAMISH...SKYKOMISH...SNOQUALMIE...TOLT...AND SNOHOMISH RIVERS
- US Weather Service Notice January 6, 2009






Port Susan Bay Estuary Restoration Restoration Site Map







Emergency Flood Release Structure



Construction Schedule



- September 2011 Project to Bid
- Jan-May 2012 Site de-watering
- June-September 2012– levee construction
- July 2012 Emergency flood structure construction

Heritage









Acknowledgements

Washington Department of Fish and Wildlife (Estuary Salmon Restoration Program)

Washington Recreation and Conservation Office

(Salmon Recovery Funding Board)

Estuary Habitat Restoration Council

(NOAA; EPA; USFWS; USDA/NRCS; USACOE)

















