

ROLE OF LANDSCAPE CONSERVATION COOPERATIVES IN EVERGLADES RESTORATION

GEER April 2017

Steve Traxler¹, Todd Hopkins¹, Beth Stys² ¹US Fish and Wildlife Service ²Florida Fish & Wildlife Conservation Commission, Peninsular Florida Landscape Conservation Cooperative

Outline of Presentation

- National and Local LCC
 Florida Threats
 Landscape conservation design

 Scenarios and CLIP
 - b) Conservation targets
 - c) Impact assessments
 - Conservation Planning Atlas
- 5. Incentives





The Landscape Conservation Cooperatives

- 22 individual, self-directed partnerships
 - Steering Committee
 - LCC Staff

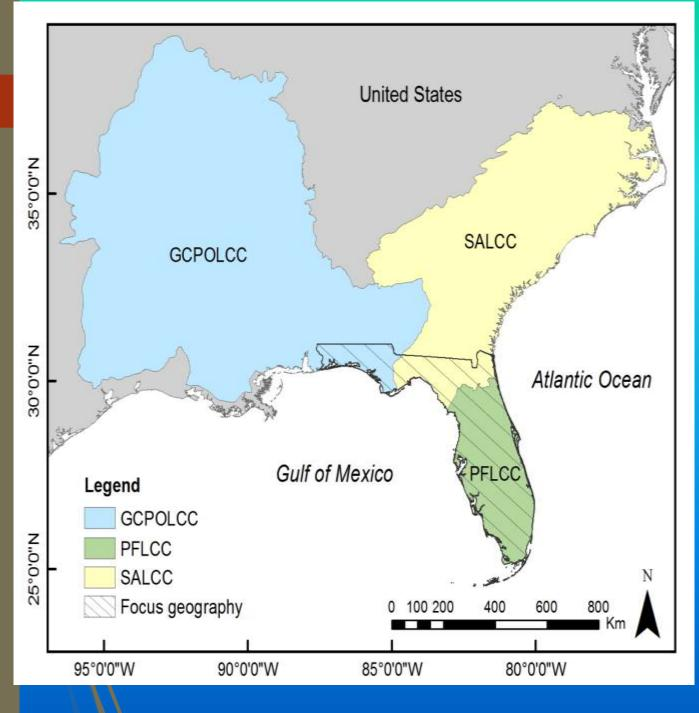
North American continent, Pacific Islands and

the Caribbean

Applied conservation science partnerships:

- Federal agencies
- Regional organizations
- State agencies
- Tribes
- NGOs
- Private stakeholders
- Universities
- Other entities





PFLCC: An applied conservation science partnership among local, state, and federal agencies, tribes, non-governmental organizations, universities, and other stakeholders to benefit fish and wildlife and associated habitats.

The function of the PFLCC is to facilitate landscape-level

- 1) planning,
- 2) design, and
- 3) implementation of conservation strategies for fish and wildlife species

PFLCC Steering Committee Organizations

Family Lands Remember, LLC The Nature Conservancy FL Fish & Wildlife Conservation Commission **U.S. Fish & Wildlife Service** National Parks Service (Everglades) National Wildlife Refuge Association Florida Natural Areas Inventory **SW FL Water Management District FL Sea Grant Extension** FL Dept. of Ag. And Consumer Services **Southeast Aquatic Resources**

US Forest Service

Florida Forest Service

Nature Coast Biological Station

University of Florida

Florida Farm Bureau Federation

The Conservation Fund

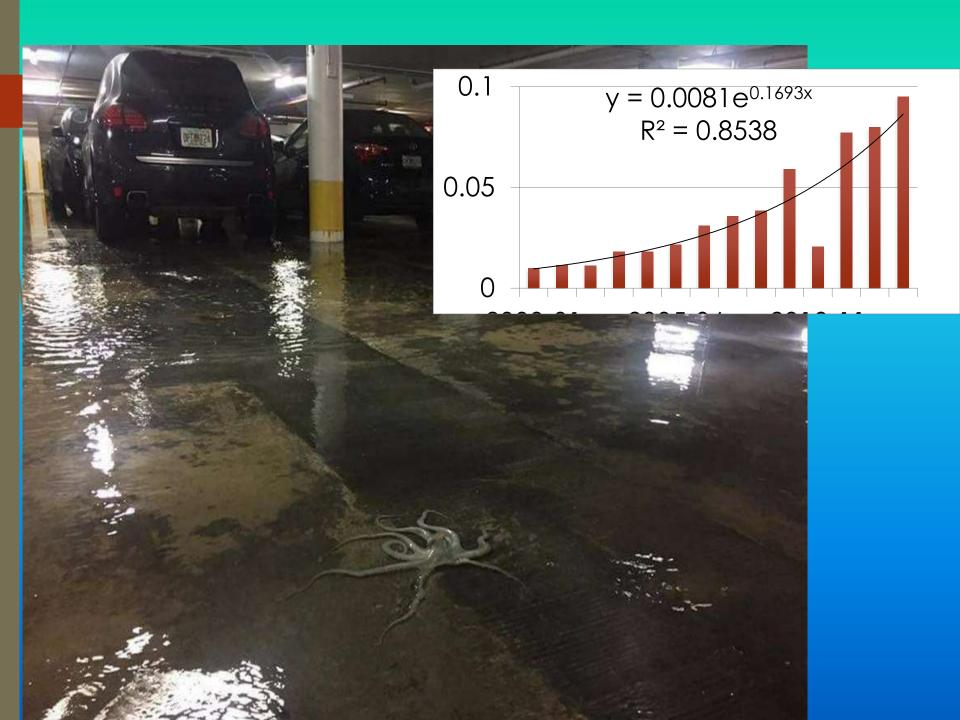
Plum Creek

Florida Forestry Association

NOAA

USGS

USDA NRCS



Sea Level rise scenarios

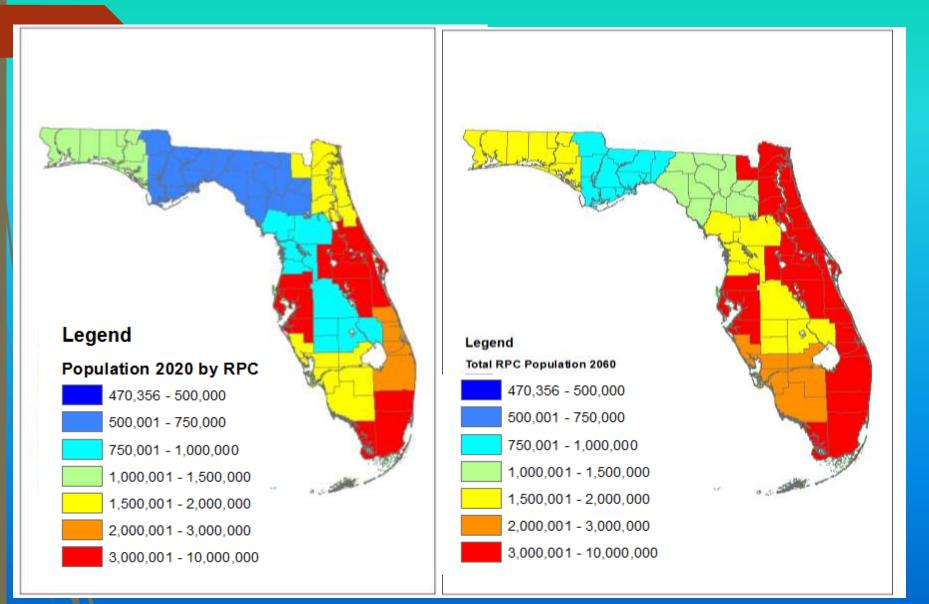
 Table 5. GMSL rise scenario heights in meters for 19-year averages centered on decade through 2200 (showing only a subset after 2100) initiating in year 2000. Only median values are shown.

GMSL Scenario (meters)	2010	2020	2030	2040	2050	2060	2070	2080	2090	2100	2120	2150	2200
Low	0.03	0.06	0.09	0.13	0.16	0.19	0.22	0.25	0.28	0.30	0.34	0.37	0.39
Intermediate- Low	0.04	0.08	0.13	0.18	0.24	0.29	0.35	0.4	0.45	0.50	0.60	0.73	0.95
Intermediate	0.04	0.10	0.16	0.25	0.34	0.45	0.57	0.71	0.85	1.0	1.3	1.8	2.8
Intermediate- High	0.05	0.10	0.19	0.30	0.44	0.60	0.79	1.0	1.2	1.5	2.0	3.1	5.1
High	0.05	0.11	0.21	0.36	0.54	0.77	1.0	1.3	1.7	2.0	2.8	4.3	7.5
Extreme	0.04	0.11	0.24	0.41	0.63	0.90	1.2	1.6	2.0	2.5	3.6	5.5	9.7
										$\nabla \mathcal{T}$			\bigcirc

NOAA Technical Report NOS CO-OPS 083

GLOBAL AND REGIONAL SEA LEVEL RISE SCENARIOS FOR THE UNITED STATES

Total Population 2020 and 2060





Florida 2070 Information



Click Logo to Visit the Florida 2070 site

1000 FRIENDS FILORIDA UF GeoPlan Center

Water 2070 Information



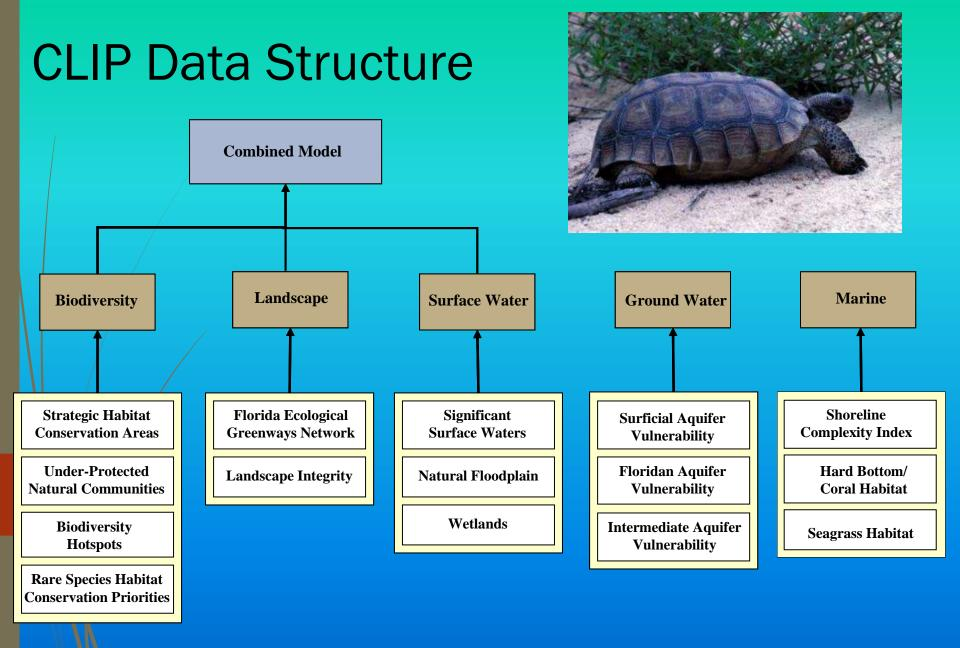
Click Logo to Visit the Water 2070 site

#florida2070

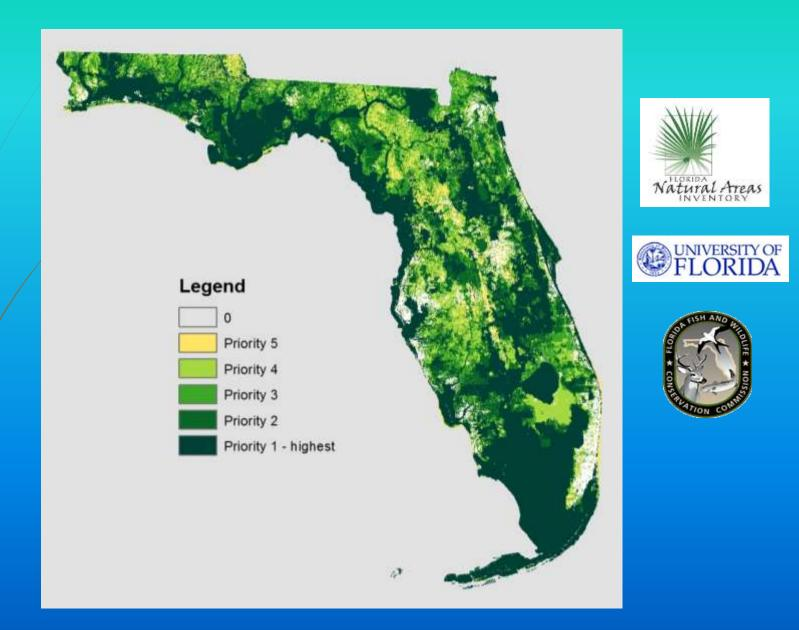
#water2070

@floridafriends

© 2017 1000 Friends of Florida • University of Florida GeoPlan Center • Florida Department of Agriculture & Consumer Services



CLIP v3.0 Aggregated Priorities





50% Fee Simple 50% Easement + Florida Forever targets

Existing distribution of density, county future land use plans

Model:

Highest current development pressure

Florida Ecological Greenways Network 2008 corridors and CLIP priorities used for conservation strategy





Defining Conservation Targets on a Landscape-scale

September 2015





Find the report at

http://peninsularfloridalcc.org/page/conservation-targets

Priority resources are the set of biological, ecological, and cultural features and ecological processes collaboratively identified as most important, and are the focus of the PFLCC's planning.

Priority resources should represent the most significant resources for the focus geography, embody the key components, and reflect the mission, vision, common interests, and values of the focus geography partners.





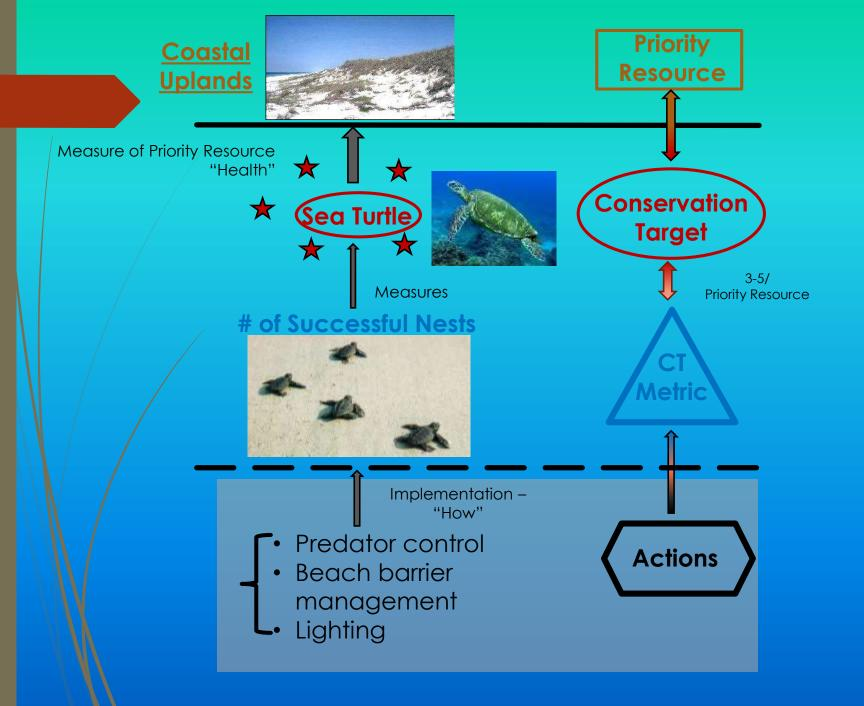
PFLCC Priority Resources

Initial Sources: Florida's State Wildlife Action Plan & the Cooperative Land Cover Map

Identified 12 priority resources:

- 9 habitat based
- 3 additional PRs, non-habitat based
- Coastal Uplands
- Pine Flatwoods and Dry \bullet Prairie
- Freshwater Forested Wetlands
- Hardwood Forested Uplands
- Freshwater Non-Forested Wetland

- High Pine and Scrub Freshwater Aquatic
 - Estuarine
 - Marine
 - <u>Cultural and Socio-</u> economic
 - Working Lands
 - Landscape Connectivity



Workshop Details:



APR 25

> Marine/Estuarine Conservation Target Identification Workshop - St. Petersbu...

by Peninsular Florida Landscape Conservation Cooperative (PFLCC)

Free

REGISTER

WORKSHOP DATES & LOCATIONS

April 25 – April 27 St Petersburg @ FWRI

MAY 2 – MAY 4 PANAMA CITY @ NOAA SEFSC

MAY 16 – MAY 18 GAINESVILLE @ DPI DOYLE CONNER BUILDING

> JUNE 20 – JUNE 22 DAVIE @ UF-IFAS FLREC

State Wildlife Action Plan 2017

2005

2012

2017

State Wildlife Action Plan

Undergoing Revision

A comprehensivo wilditlo

Stay Tuned!

conservation strategy

Florida's Wildlife Legacy Initiative



Keeping Common Species Common



Floride Fish and Wildlife Conservation Commission Vian MyFWC convelicitiesegooy Florida's State Wildlife Action Plan



A comprehensive wildlife conservation strategy



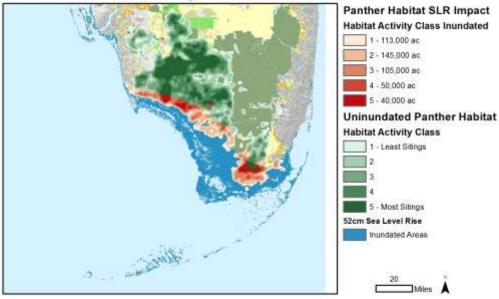


Florida's

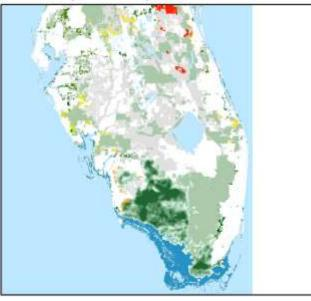


State Wildlife Grant Program

Panther Habitat Loss from SLR PFLCC Scenario 1: 2060



Greenways Development Loss PFLCC Scenario 1: 2060



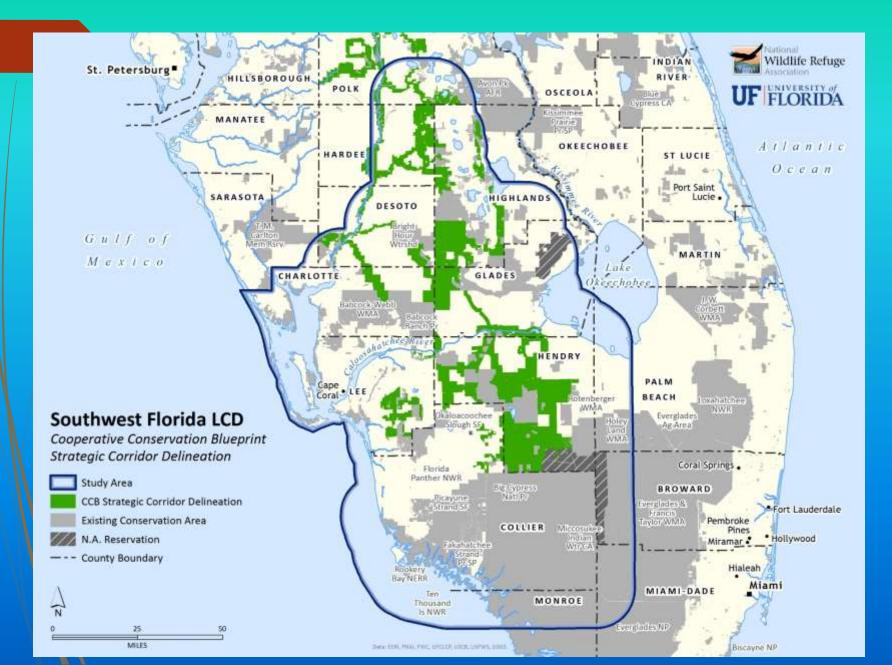


Impact Analysis Examples for Florida Panther


SLR: Sea Level Rise,
52cm rise in sea surface elevation
SLR impact (red areas) corresponds directly to the level of sightings in the Habitat Activity Class groupings

•Greenways Development Loss (red through green) are the areas of FEGNdesignated critical linkages and undeveloped greenways that would be lost to development

Taking the CCB to LCD



Expected End Product:



State of the Sout Atlantic 2015

Understanding our living landscapes









estuarine

A slightly salty sanctuary

Estuaries are partially enclosed caustal water bodies where freshwater rivers meet the ocean. This system extends upstream into tidal flats and salt manihes, and seaward to the estuary mouth. Nutrient-rich sedement and brackish water make estuaries extremely productive fish and crab nutrieries, while salt manihes fiber water and buffer countal stuarem.

Interpreting the score

Owirall, this ecosystem scored a B. The Guill Coastal Plan scored the highest, mostly driven by better scores on sparian buffers and improvious surface. The Central Coastal Plan scored the lowest, mostly driven by pioor scores on sparian buffers, crastal condition, and fresh and saltwater connectivity. This ecosystem has one of the higher scores in this assessment, yet still highlights major opportunities for improving ecosystem health.

100-30% it goot continue
 259-27% it goot continue





Building living shorelines

Coastal developers often stubilian retreating allorelines using seawalls and highbauds, risowese, hard structures worsen coastal entities and degrade estuarine habitat, listeaut of coorcrete, living sharelines use wettand and equatic plants, review tents, wood, sarut, and stone to portext the membral environment. This technique restores beautiful, functional estuaries terrelitting pergin and wildlin. Plas, installation can be fun?



PFLCC Projects

SE Conservation Adaptation St (SECAS)

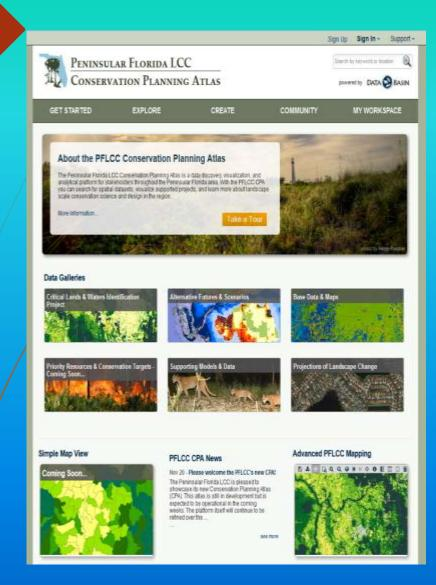


Priority Agenda Enhancing the Climate Resilience



of America's Natural Resources

COUNCIL ON CLIMATE PREPAREDNESS AND RESILIENCE.



The Conservation Planning Atlas

- Runs through DataBasin platform
- Designed by: Conservation Biology Institute
- Designed for showcasing spatial datasets, projects, and efforts
- Will be the home for PFLCC Conservation Design and other deliverables

https://pflcc.databasin.org/

"We do not inherit the earth we borrow it from our grandchildren" Native American Saying

Future Land Programs in Florida

P2000 1.7 million acres, Florida Forever 707,740 acres of land with \$2.89 billion

Future potential tools

Restore Act

Amendment 1 (Water and Land conservation)

Contact Information

Sarah.Friedl@MyFWC.com Peninsular Florida LCC Marine/Estuarine Lead


Caroline.Gorga@MyFWC.com FWC (Florida's Wildlife Legacy Initiative) Peninsular Florida LCC

Beth.Stys@MyFWC.com FWC (Fish & Wildlife Research Institute) Peninsular Florida LCC Science Coordinator

Steve Traxler@fws.gov USFWS Peninsular Florida LCC Science Coordinator

Todd Hopkins@fws.gov Peninsular Florida LCC Coordinator

PFLCC CPA: https://pflcc.databasin.org/ PFLCC website: http://peninsularfloridalcc.org/

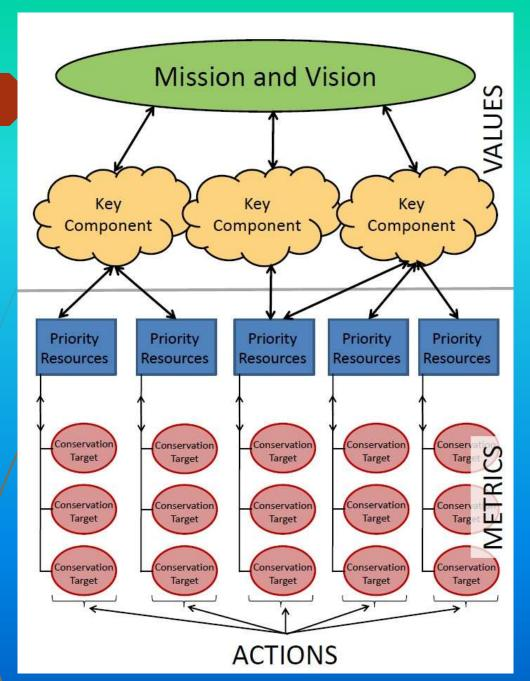


Examples of Conservation Targets

Identify 3-5 Conservation Targets/Priority Resource

- Endpoints may differ regionally
- Existing data and programs ideal (development, expansion an option)
- Data discovery post workshop presented to sub-teams

Priority Resource	Measurable Attribute	Metric	Target		
Estuarine	Mangrove Extent	Hectares (ha)	Maintain 230,704 ha		
Coastal Uplands	Amount of altered beach	Linear miles	Reduce amount of altered beach by 25% by 2030		
Pine Flatwoods and Dry Prairie	Bird habitat suitability	Index of habitat suitability	Achieve and maintain "high" status on 80% of pine flatwoods		



Vision:

PFLCC is a valued resource for conservation design and delivery that supports a Florida landscape comprised of functional and interconnected ecosystems valued by citizens that contribute to regional and national conservation landscape connectivity.

Mission:

To foster landscape scale conservation to sustain natural and cultural resources for future generations.