Hypersalinity Impacts on Seagrass and Molluscan Communities in Western Florida Bay

Rachael Stevenson¹, Andre Daniels¹, Bethany Stackhouse², Lynn Wingard², & Erin Smith¹

U.S. Geological Survey, Davie¹, Fl & U.S. Geological Survey, Reston, VA²




Overview

1. Introduction

- 2. Project
- 3. Results

4. Current Status

5. Conclusion




Florida Bay

- Shallow estuary
- Between Florida mainland and the Florida Keys
- Nesting, nursery, and feeding grounds



Seagrass

One of the most productive marine ecosystems







Thalassia testudinum

Syringodium filiforme

Halodule wrightii

Die-off

- Localized drought 2014-2015
 - Caused lack of freshwater
 - Increased salinity up to 65 ppt
- Seagrass communities collapsed in summer and fall 2015

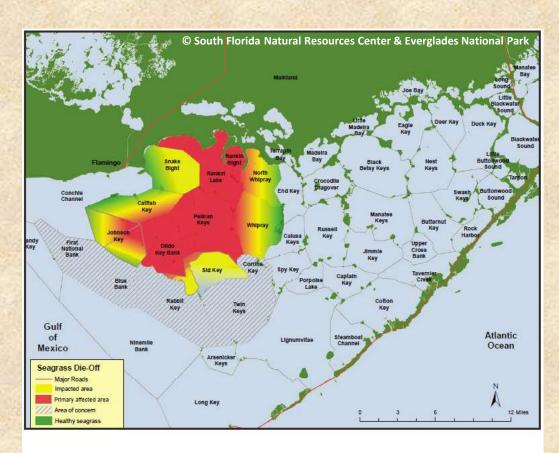
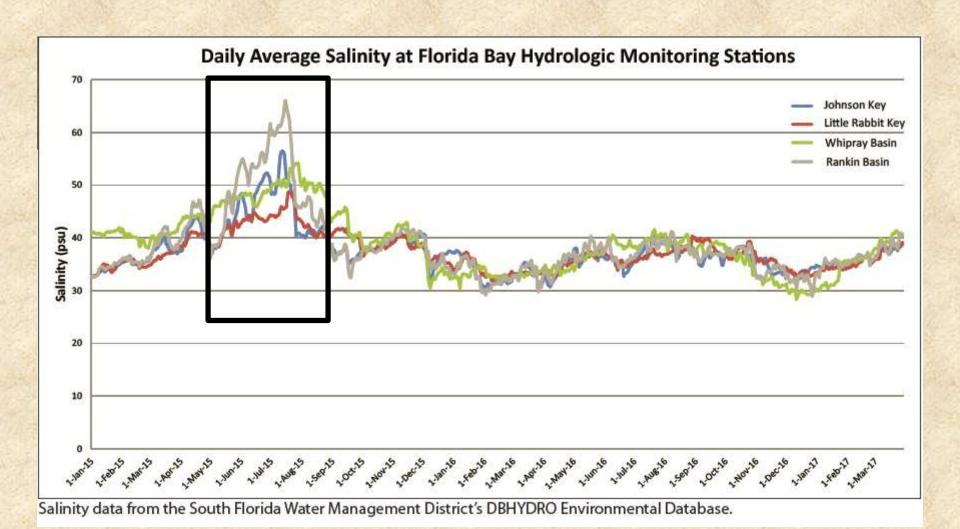


Figure 6. Area of Florida Bay turtle grass die-off event in July 2015 through February 2016. Red = area containing dead turtle grass in patches of varying size; not 100% dead. Yellow = mixed live/dead impacted areas. Green = healthy turtle grass. Striped area = dense seagrass most at risk of die-off expansion.

Die-off



Die-Off



Little Rabbit Key, October 2016

Johnson Key, August 2016

Die-Off



Whipray Basin, August 2016



Rankin Basin, October 2016

Hypotheses

1. High salinity values due to the 2014-2015 drought conditions were the cause of the seagrass die-off

2. The seagrass die-off has an effect on the abundance and diversity of the molluscan communities

Field Sampling

- September 2015- Present
- Four sites
 - Little Rabbit Key
 - Johnson Key
 - Rankin Basin
 - Whipray Basin
- Monitor
 - Water quality
 - Seagrass assessment
 - Mollusk diversity and abundance



Field Sampling









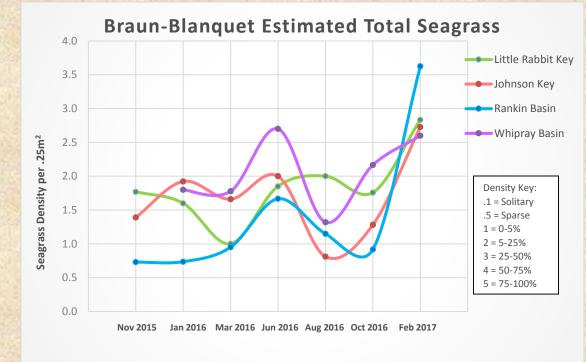


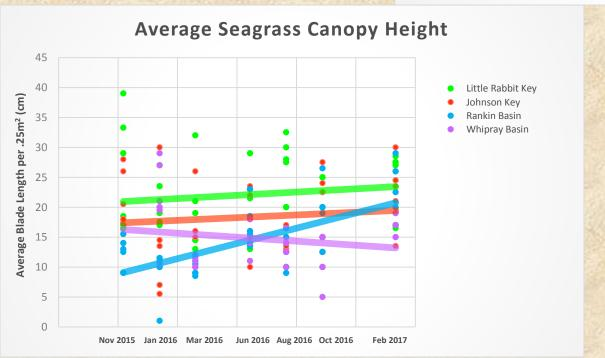




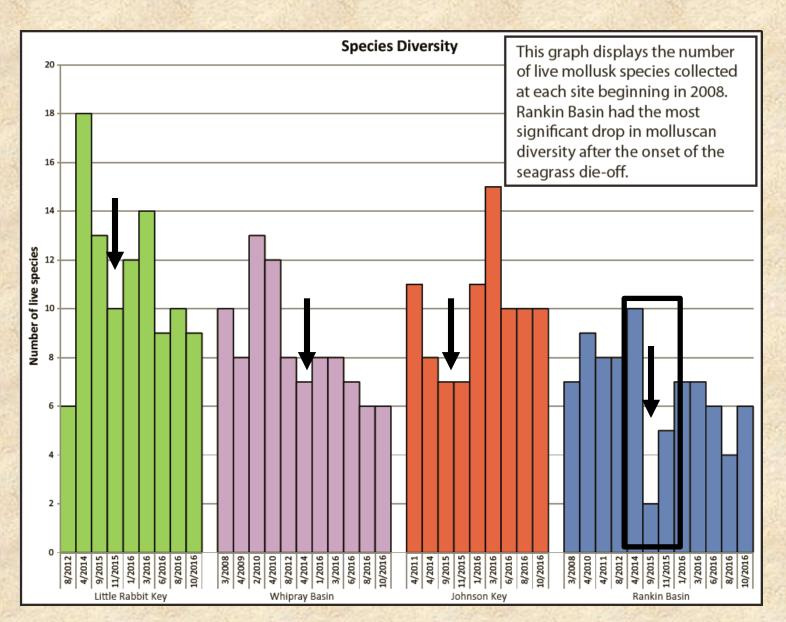


Results





Species Diversity



Current Status Updates



Little Rabbit Key, February 2017



Johnson Key, February 2017

Current Status Updates



Whipray Basin, February 2017



Rankin Basin, February 2017

Conclusion

- Little Rabbit Key has remained stable and healthy
- Johnson Key and Rankin Basin have shown signs of recovery
- Whipray Basin is showing signs of a potential die-off
- Continue to monitor every 16 weeks
 - Water quality
 - Seagrass condition
 - Mollusk abundance and diversity

Acknowledgements



- USGS Everglades Priority Ecosystems Science (GEPES)
- NPS Study EVER-00141
- USGS Seagrass Lab, Nova Southeastern University
- Project database: Http://sofia.usgs.gov/exchange/flaecohist/.