

#### Communications



**Todd Hopkins** Coordinator, Peninsular Florida Landscape Conservation Cooperative

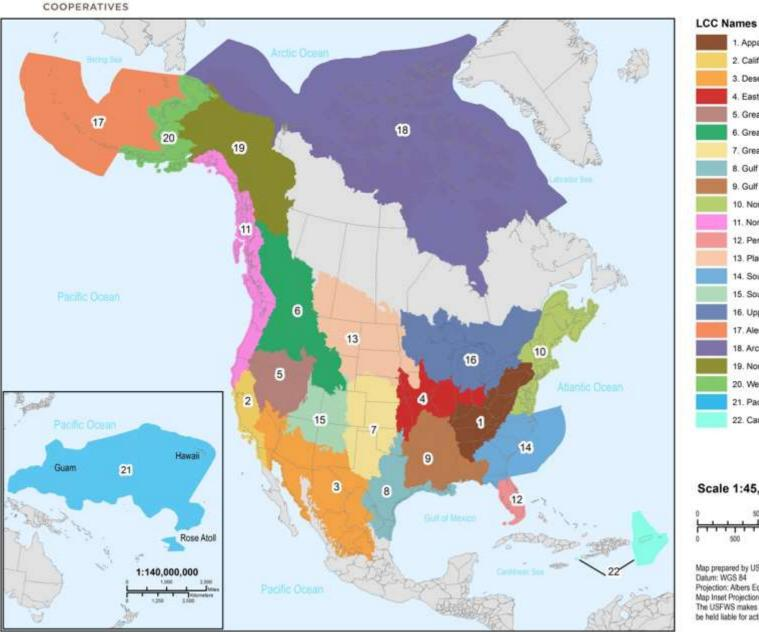







#### Landscape Conservation Cooperatives (LCC) Network Map

Landscapes capable of sustaining natural and cultural resources for current and future generations.





#### Scale 1:45,000,000



Map prepared by USFWS August 2015 Datum: WGS 84

Projection: Albers Equal Area Conic

Map Inset Projection: Equidistant Conic - Central Meridian 180 degrees The USFWS makes no warranty for use of this map and cannot be held liable for actions or decisions based on map content.





#### **Communication Goals**

Advance the knowledge of, support for, and engagement in, landscape-scale conservation across the LCC Network

Build Comms

Capacity

```
Share
Best Practices
```



how do we get there?

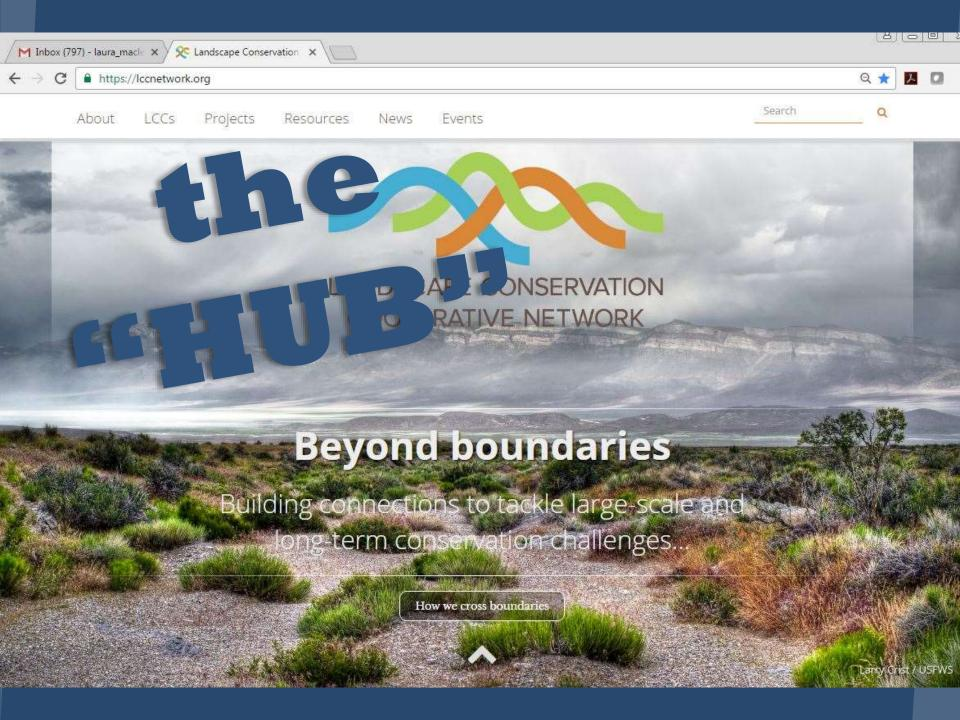


# Digital Strategy





- Create
- Curate
- Communicate





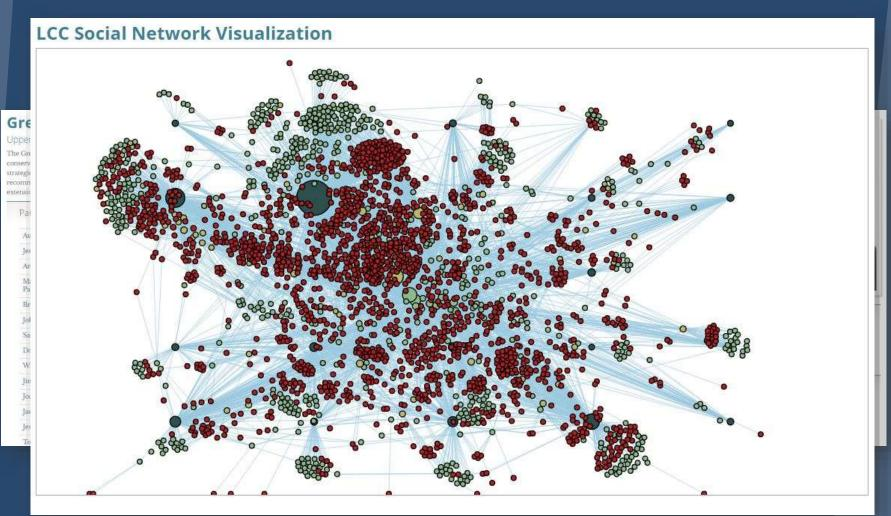






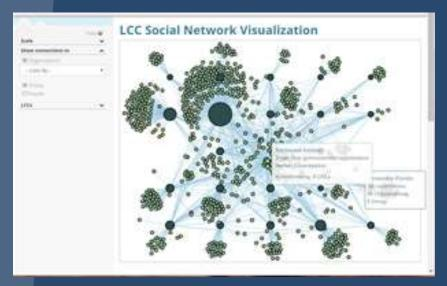


### the engagement engine...










**Examine Nodes** 



**Find Influencers** 





On Oct. 14, 2015 – we launched with:

1,000 pages of content  $\rightarrow$  4,600 pages

100 search sessions

→ 2,000 sessions

3,000 page views

→ 12,000 views





# @LandscapeCC









