National Park Service U.S. Department of the Interior



The Hole-in-the-Donut Wetland Restoration Project

Craig S. Smith¹, Lauren Serra^{1,2}, Yuncong Li³, Patrick Inglett², Kanika Inglett², and K. Ramesh Reddy²

¹South Florida Natural Resources Center, Everglades National Park ²Soil & Water Science Department, University of Florida ³Tropical Research and Education Center, University of Florida

South Florida Natural Resources Center

National Park Service U.S. Department of the Interior



The Hole-in-the-Donut Restoration

- 6,600 acres of previously farmed land
- Added to Everglades N.P. in 1970's
- Restoring natural vegetation communities





Hole-in-the-Donut

South Florida Natural Resources Center

National Park Service U.S. Department of the Interior



Farming altered soils

- Furrows, fertilization, rockplowing
- Outcome is a variety of disturbed communities
 - Monoculture of Brazilian pepper (Schinus terebinthifolius)
 - Dense native shrub community
 - Relatively natural vegetation on a furrowed landscape 40 yrs later
- Goals
 - Restore natural communities
 - Support natural landscape processes (fire, sheetflow, etc.)





South Florida Natural Resources Center

National Park Service U.S. Department of the Interior



Pre-Farming Land Cover

- Most of HID marl prairie
- ~15% pine rockland
- Few sloughs, hammocks





South Florida Natural Resources Center

HID Farming History

- Farming begun before 1940
- First farmed deeper marl
 - Irregular fields in finger glades
 - Large marl areas in SE HID
- Rockplowing moved farming to higher rocky areas
- Farmland abandoned from pre-1940 to 1975



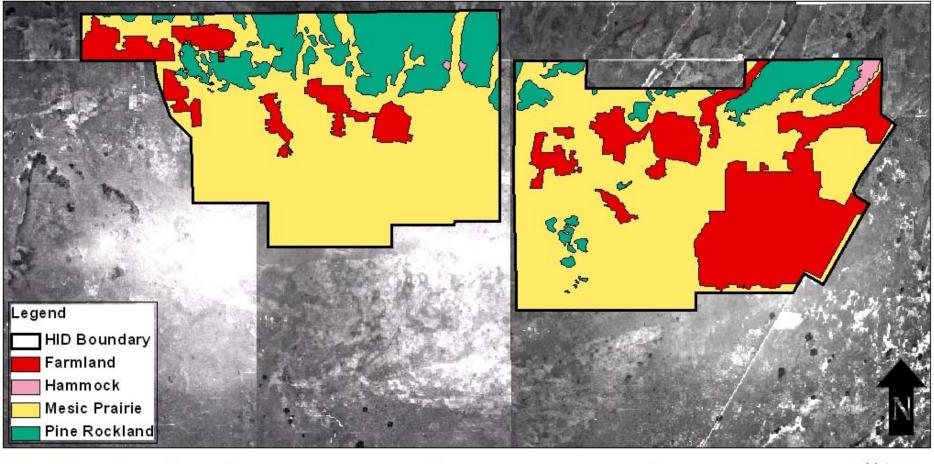


National Park Service U.S. Department of the Interior



National Park Service U.S. Department of the Interior

Hole-in-the-Donut 1940's Aerial Interpretation by Vegetation Cover



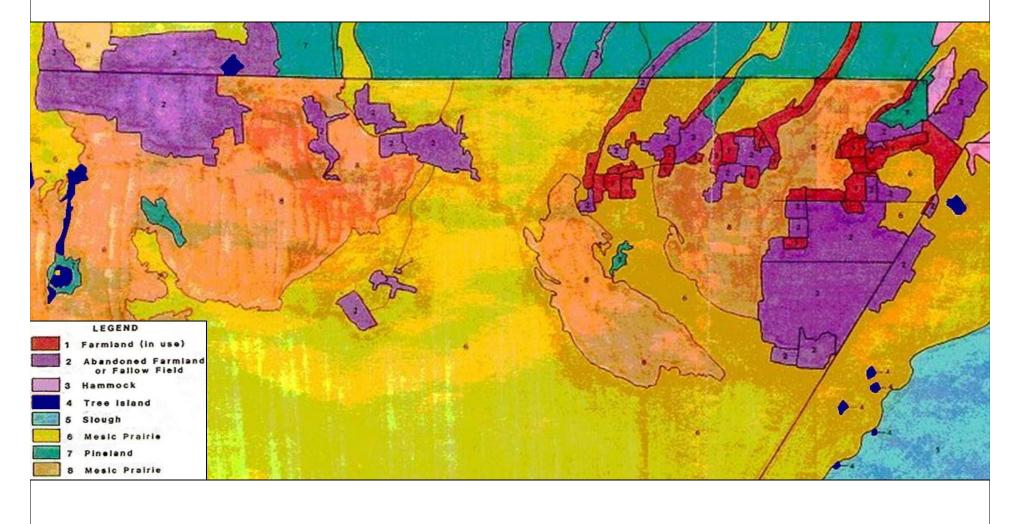
<u> </u>				Meters	
0	1,500	3,000	6,000	9,000	<mark>12,000</mark>

National Park Service U.S. Department of the Interior

HATTOMAC PARK SERVICE

South Florida Natural Resources Center

Hole-in-the-Donut 1952 Aerial Interpretation by Vegetation Cover

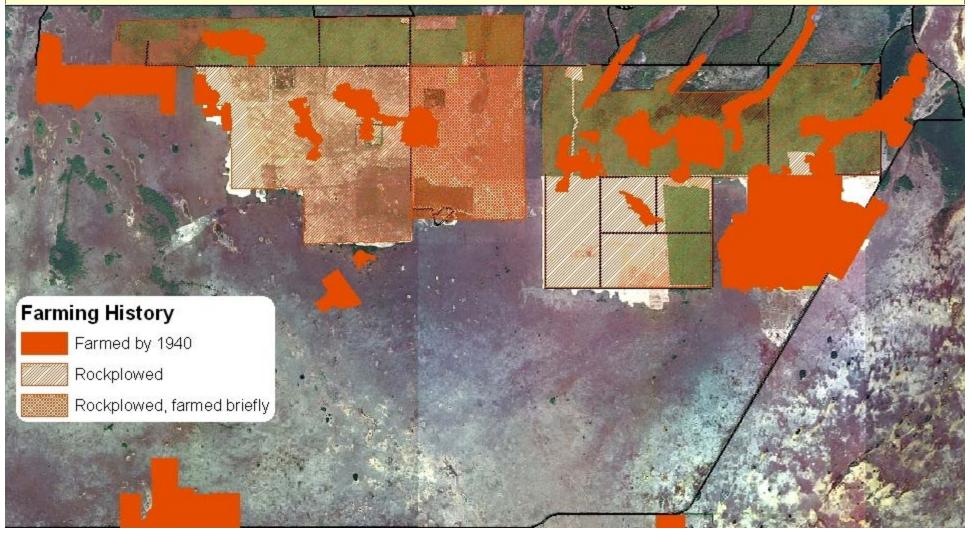


South Florida Natural Resources Center

National Park Service U.S. Department of the Interior



Post-Rockplowed Map

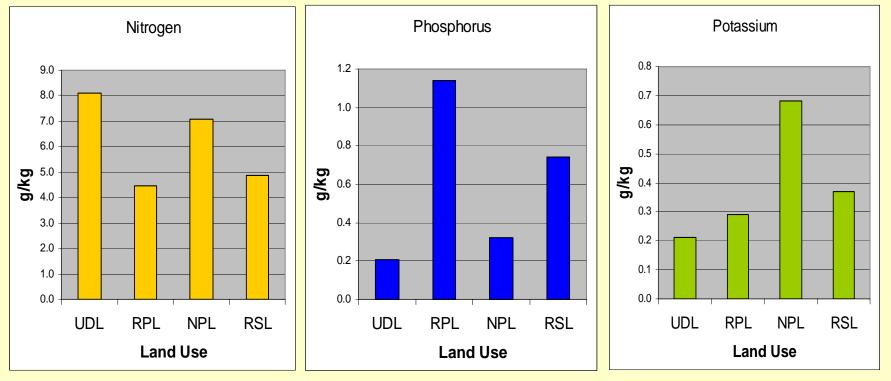


South Florida Natural Resources Center

National Park Service U.S. Department of the Interior



Soil Nutrients



KEY: UDL = undeveloped, RPL = rockplowed, NPL, NPL = not rockplowed, RSL = restored

From: Li, Yuncong and Michael Norland. 2001. The role of soil fertility in invasion of Brazilian pepper (Schinus terebinthifolius) in Everglades Nationa Park, Florida. Soil Sci. 166:400-405.

South Florida Natural Resources Center

National Park Service U.S. Department of the Interior



Rockplowed Brazilian Pepper



National Park Service U.S. Department of the Interior



Brazilian Pepper pre-restoration



- 95% Schinus cover
- Dense, monospecific
- Rockplowed soils
 - P-enrichment
 - Lower N
 - Similar K

South Florida Natural Resources Center

National Park Service U.S. Department of the Interior



Previous attempts to restore the Hole-inthe-Donut (1972-1989)

- Planting pine and hardwood seedlings
- Direct seeding of pines and hardwoods
- Transplants (plugs) of native grasses and sedges
- Mowing
- Disking
- Bulldozing and other mechanical methods
- Controlled burning
- Herbicide treatments
- Partial Substrate removal

National Park Service U.S. Department of the Interior



Only Successful Treatment

National Park Service U.S. Department of the Interior





South Florida Natural Resources Center

National Park Service U.S. Department of the Interior





Step 3: Material Hauled to Soil Disposal Mound

Step 2: Windrows



Step 4: Final Scrape



National Park Service U.S. Department of the Interior



Recently Restored

South Florida Natural Resources Center

National Park Service U.S. Department of the Interior



Restoration Outcome

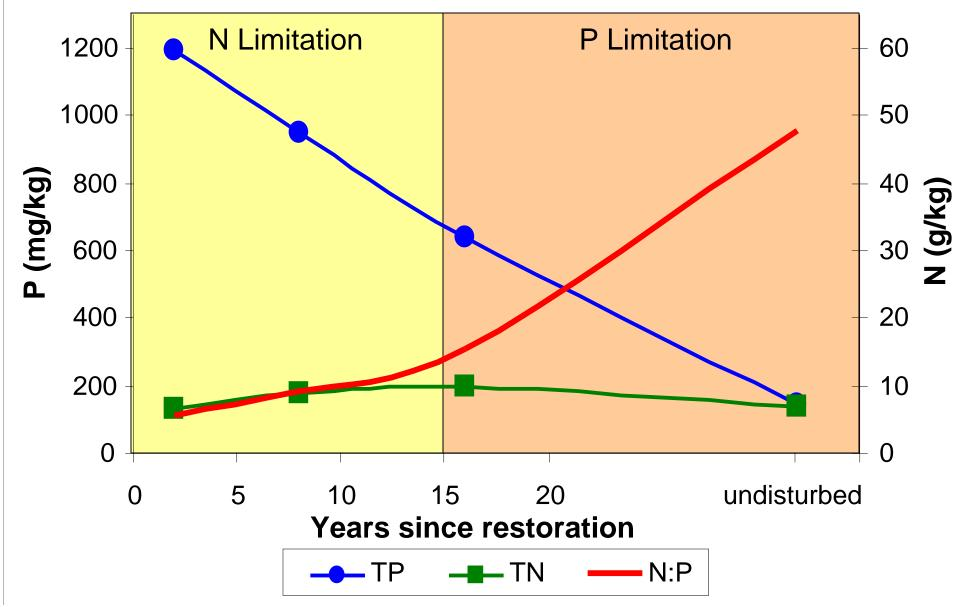
- Native plant community
- Initially N limited
- Shift to P-limitation over time
- Soil accumulation



National Park Service U.S. Department of the Interior

HAFIORAL PARK SERVICE

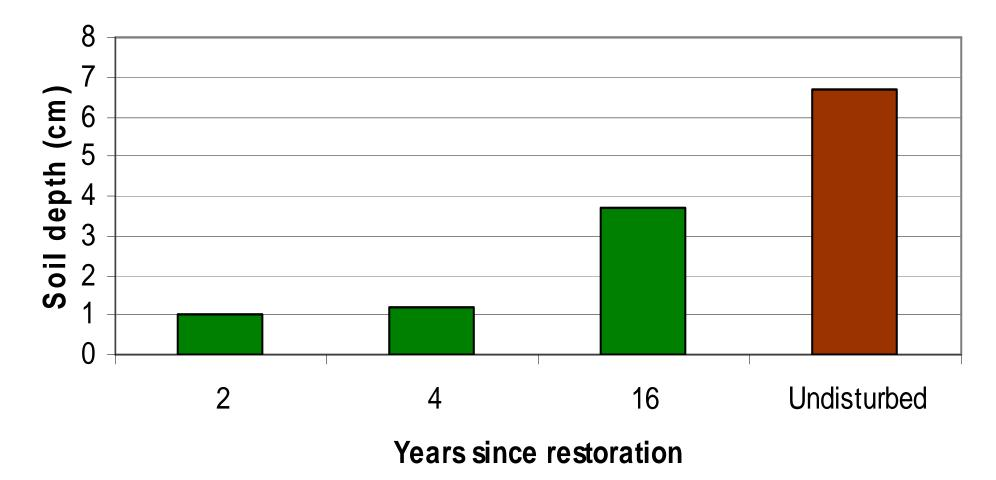
South Florida Natural Resources Center



National Park Service U.S. Department of the Interior



Soil depth as a function of time since restoration




South Florida Natural Resources Center

National Park Service U.S. Department of the Interior



Soil Nutrients



KEY: UDL = undeveloped, RPL = rockplowed, NPL, NPL = not rockplowed, RSL = restored


From: Li, Yuncong and Michael Norland. 2001. The role of soil fertility in invasion of Brazilian pepper (Schinus terebinthifolius) in Everglades Nationa Park, Florida. Soil Sci. 166:400-405.

South Florida Natural Resources Center

National Park Service U.S. Department of the Interior



Non-Rockplowed Finger Glade



South Florida Natural Resources Center

National Park Service U.S. Department of the Interior



Non-Rockplowed Furrows



South Florida Natural Resources Center

National Park Service U.S. Department of the Interior



Conclusion

- Rockplowing and fertilization altered HID soils
- Phosphorus-rich farmland was invaded and dominated by Brazilian pepper
- Successful restoration of Brazilian pepper-dominated areas requires complete soil removal
- Shift from N to P-limitation following restoration
- Need additional data on soil nutrient levels, particularly P, in non-rockplowed areas

National Park Service U.S. Department of the Interior



