The Role of CERP in Addressing Lake Okeechobee Watershed Issues

> Stu Appelbaum Deputy for Restoration Program Management Army Corps of Engineers, Jacksonville District

Rescuing an Endangered Ecosystem: The Plan to Restore America's Everglades



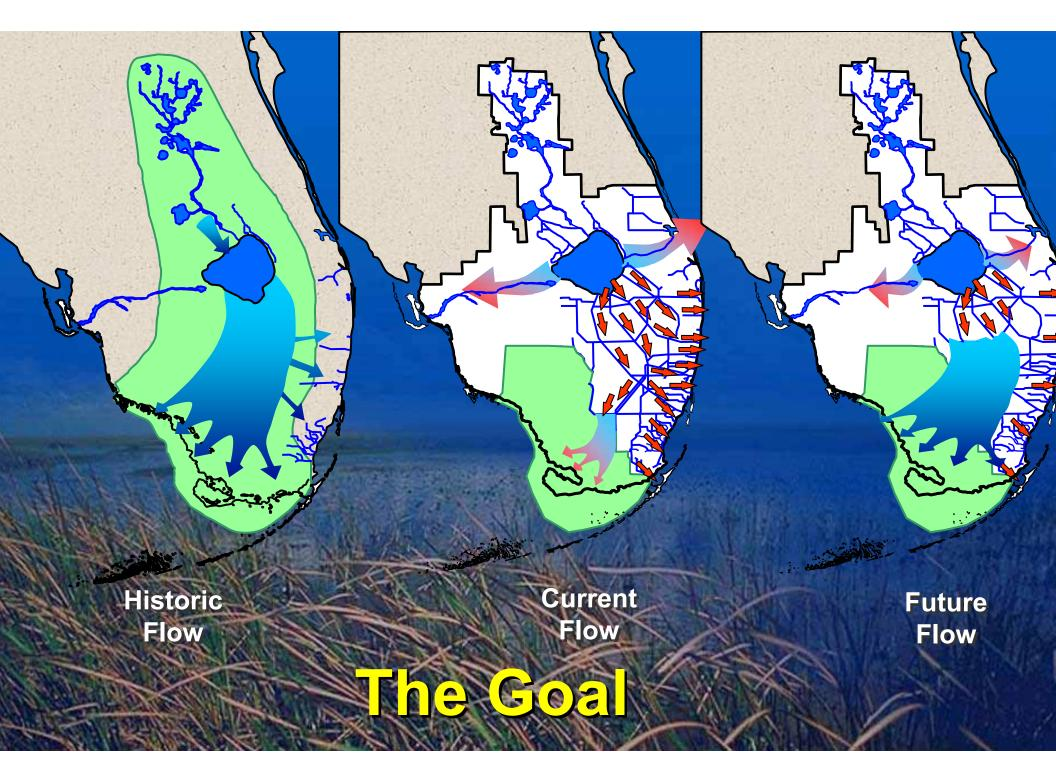
Comprehensive Review Study (The Restudy)

July 1999

On December 11, 2000, the President signed the Water Resources Development Act of 2000, approving:

Comprehensive **Everglades** Restoration Plan (CERP)

A program providing for the restoration, preservation, and protection of the south Florida ecosystem while providing for other water-related needs of the region.



68 CERP Components



Surface Water Storage Reservoirs – 180,000 acres



Aquifer Storage & Recovery – 330 wells



Stormwater Treatment Areas (STAs) – 36,000 acres



Reuse Wastewater – 2 Regional plants

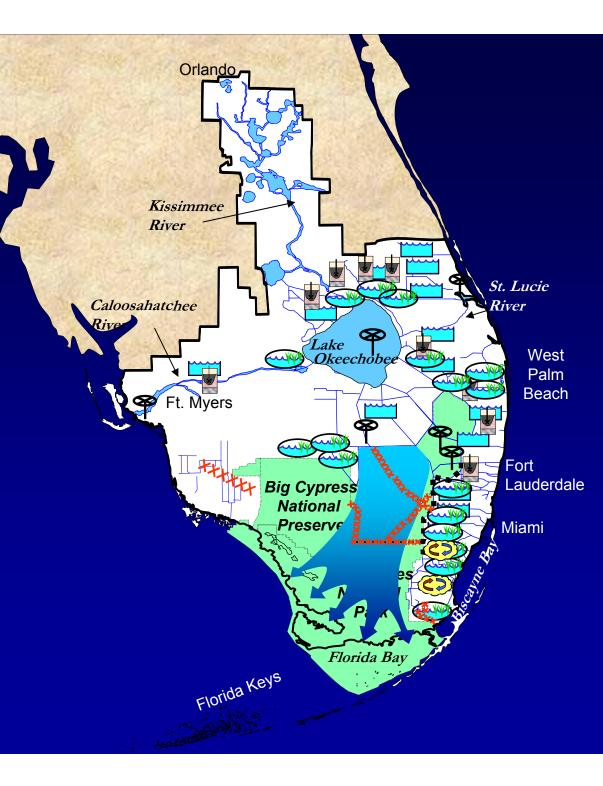


XXXXX

Seepage Management

Removing Barriers to Sheetflow – 240 miles

Operational Changes - Rainfall Based Deliveries



Yellow Book Headwaters Storage Reservoirs

North of LO Taylor Creek/Nubbin Slough C-44 EAA C-43 Southern L-48 200,000 ac-ft 50,000 ac-ft 40,000 ac-ft 360,000 ac-ft 160,000 ac-ft <u>48,000 ac-ft</u> 858,000 ac-ft





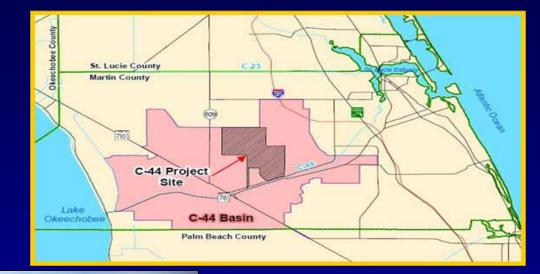
Yellow Book Aquifer Storage and Recovery

CERP ASR Sites	Wells
Lake Okeechobee	200
Caloosahatchee	44
L-8 Basin	10
C-51 Basin	34
Central PBC	15
<u>Hillsboro</u>	30
TOTAL	333

Note: Design Capacity for each ASR well = 5 million gallons per day (mgd).

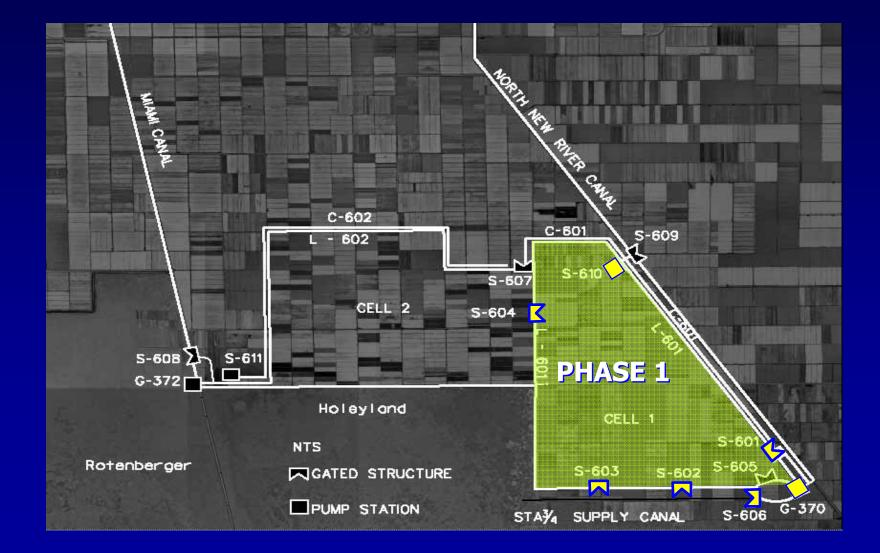
C-44 Reservoir and STA

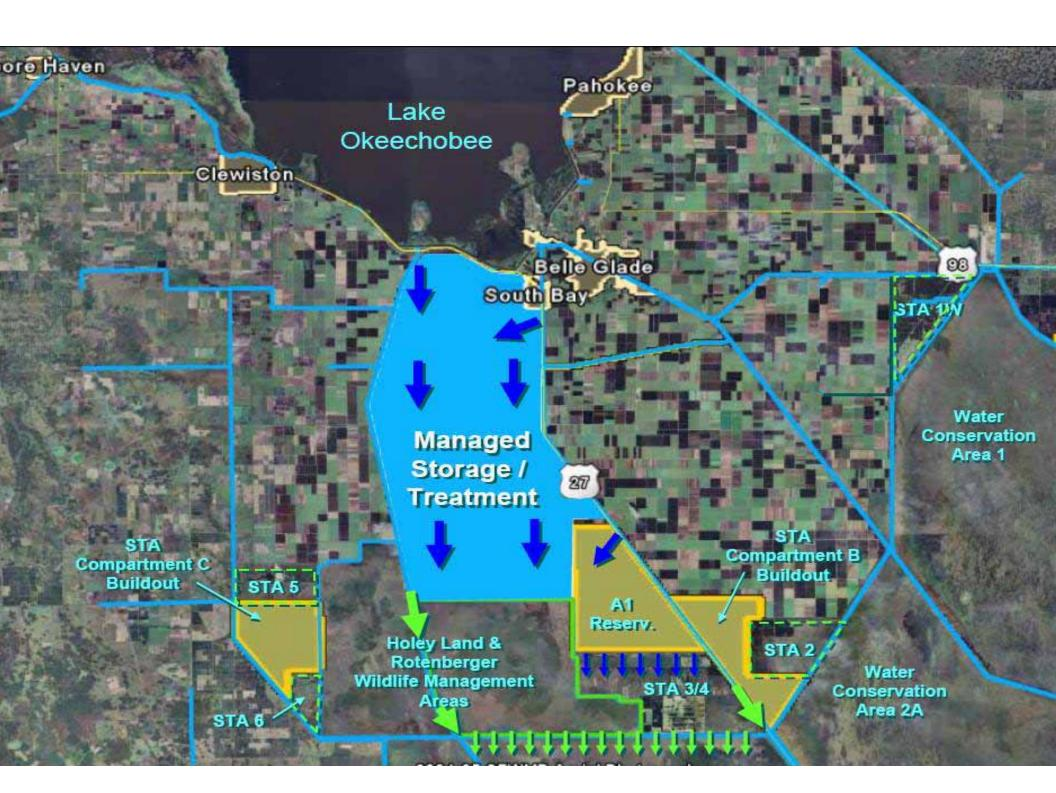
- Storage: 30,000 acre-feet
- STA 2,000 acres
- SFWMD Test Cell





Everglades Agricultural Area Storage Reservoir

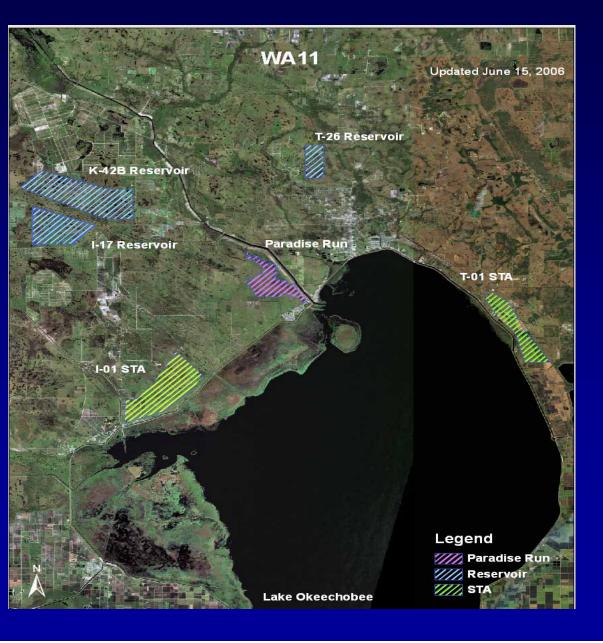




C-43 Basin West Reservoir



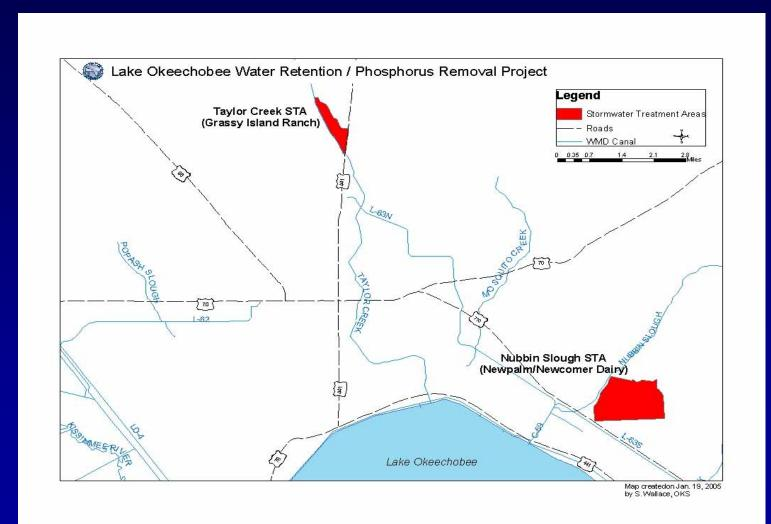
Lake Okeechobee Watershed



Water Storage & Treatment

- K42 Reservoir 161,263 ac-ft
- I-17 Reservoir 79,560 ac-ft
- T-26 Reservoir 32,000 ac-ft
- T-01 STA 3,975 acres
- I-01 STA 8,044 acres

Project Locations



Taylor Creek STA

- 190 acres
- Located on Taylor Creek
- Contract Amount: \$2,872,797
- Former land use: beef cattle
- Contract completion: July 2005



Nubbin Slough STA

- 780 acres
- Located on Nubbin Slough
- Contract amount: \$8,863,769
- Former land use: dairy
- Contract completion: September 2005



Questions?